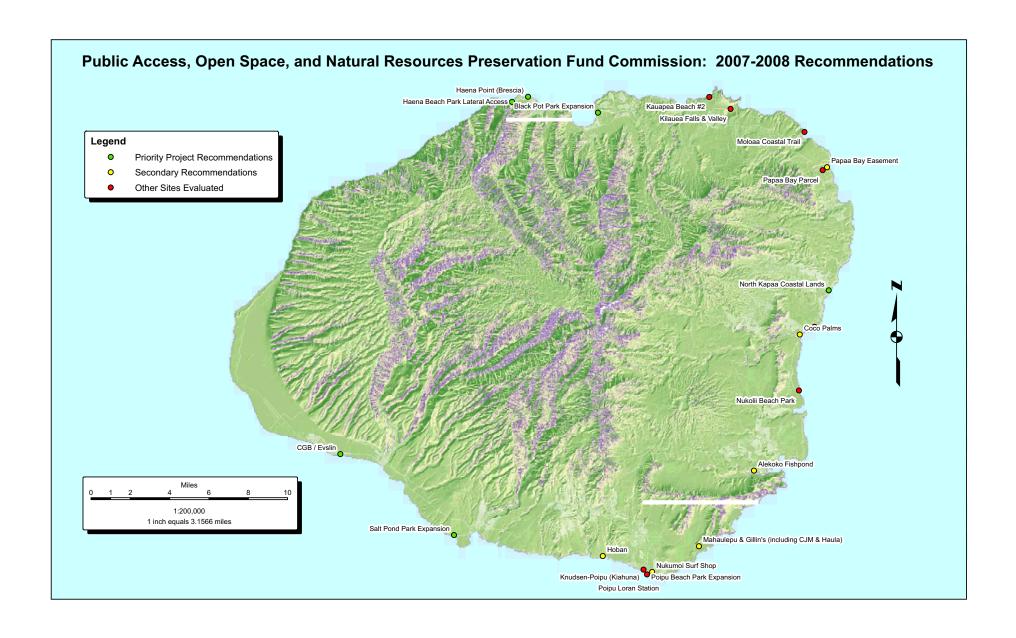
Appendix E

Island Map Indicating All Acquisition Recommendations



Appendix F

Westside Field Trip Report



Westside Field Trip: Sites Visite

- 1. Hanapepe Valley
- 2. Kekaha Beach Park
- 3. Kikiaola Small Boat Harbor
- 4. Salt Pond Park
- 5. Alexander Reservoir Road
- 6. Alekoko Fish Pond

And Drive-bys


General Observations

- In this region, there is a lack of public access to mauka areas, with the exception of hunting access and Kokee
- Beach Park is the only major shoreline park between Poipu Beach Park and Polihale State Park, a distance of over 30 There is a relative lack of public shoreline parks. miles of coastline
- The few existing public shoreline rights-of-way appear to be encroached by adjacent private developments
- There is no system of shoreline trails or interconnected access-ways


More General Observations


- case around most of Kauai, with open space and naturalized areas being converted to residential, multi-family, and visitor Coastal areas are under development pressure, as is the
- While large-lot agricultural subdivisions are not currently as dominant here as in other regions, they have the potential to restrict or block traditional public access
- areas in their existing state with no additional development or · Residents have expressed the need to maintain certain accommodation of increased use

the State Dept. of Transportation. The scenic views from the overlook at middle ground Hanapepe Valley Overlook on Kaumualii Highway is a scenic overlook maintained by Janapepe Valley and background are intact (northern valley wall and mauka valleys).









include red valley walls, and a setting where agriculture in small farms and a naturalized setting predominate. There is hiking potential, however there are concerns that public access and associated publicity will interfere with This is a rural agricultural area, with active agriculture. Scenic values existing agricultural operations.

Hanapepe Valley (east road)

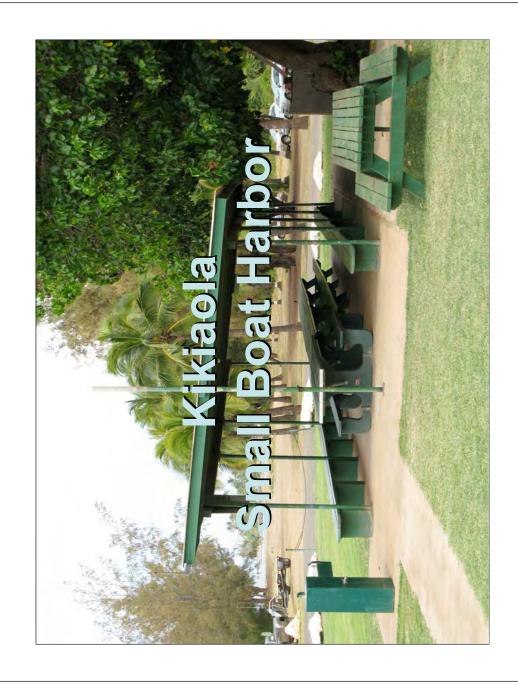
highway, was cleared of trash by the County (at the community's request). The area was currently being used as vessel parking by a commercial tour This undeveloped area on the west bank of Waimea River, near the boat operation.

Waimea River

This second ditch area has a grassy lawn with small pavilions near the lifeguard tower. Beach Park to Polihale State Park. The existing portable toilets could be relocated to Larger pavilions may be needed. This is the only public beach park from Salt Pond avoid obstructing views of Niihau.


Recommendations for acquisition was received to consider the Knudsen parcel in threatened. There is a need to check the legal status of these access-ways to ensure that they are recorded. Perhaps 'public access' signage is required. There are narrow unpaved accesses from Kaumualii Highway that appear Kekaha and access and parking through Faye's former dairy area.

ways in Kekaha-Waimea from Kaumualii Highway Public Shoreline Access









impacts to ongoing traditional salt-making activities, including problems associated This is an area with multiple resources--natural, cultural, recreational--and multiple This is a significant area for the public. There are concerns about adverse management of the entire Puolo Point area through comprehensive planning and with the existing roadway through Salt Pond. There is the potential for better coordinated preservation efforts.


Puolo Point Area


(Salt Pond Beach park, Hanapepe Salt Pans, Burns Field Area)


city on some weekends and holidays. The existing camping area is nly major beach park from Poipu Beach Park to Polihale State Park. This is the park adja















There are concerns about increased adverse impacts, including impacts on water quality caused by the runway/airfiled and the unregulated public use in open land makai of the Expanded use of the sandy beach by vehicles and unregulated camping were observed. runway and near the salt pans.






There is potential for a coastal trail system along the shoreline from Salt Pond Beach Park through harbor lands or adjacent lands and extending eastward.


Port Allen Small Boat Harbor

and Access from aumualii Highwa Alexander Reser lii Highway due to a new gated orical trail system to Mt. Kahili. y determine the s and construction and maint quisition of expande This is part of an his access from Kaumu



















There is potential for more access to mauka areas for hiking, hunting, horseback riding, and other activities with coordinated scheduling. Motorcycles would likely be incompatible.
























This historical fishpond is now overgrown with invasive vegetation on the fishpond walls and there is heavy siltation in the pond. There is potential for acquisition and restoration. Alekoko Fish Pond This site has cultural values, scenic and open space values.







Appendix G

Public Input Brochure

About the Open Space Program

Kauai's Open Space Program was established in an effort to protect and preserve the places Kauai's people hold dear. A small portion of the island's property taxes were set aside in a special fund, an advisory commission was established, and the program was staffed. Now after a few years of appropriations, the "Open Space Fund" is over 1.2 million dollars and growing.

Program staff and members of the Public Access, Open Space, and Natural Resources Preservation Fund Commission seek public input each year in order to establish priorities for use of the Open Space Fund. These recommendations are then transmitted to the County Council and Mayor for their consideration.

This year, we will hold six public meetings around Kauai to present background information about the program and seek public input. We will also launch an online survey to gather public input, but equivalent paper survey forms will be available to people who prefer them.

Please join us this year as we seek your input. Only you can make this a truly countywide, community input process.



Mahalo for your time and participation!



Please take our public survey
Please take our public survey
at www.Kauai.gov/OpenSpace.

Open Space Program Kaua'i Planning Department 4444 Rice Street, Suite A473 Lihue, HI 96766

(808) 241-6677

www.Kauai.gov/OpenSpace



2007 Public Input Process



www.Kauai.gov/OpenSpace

Kaua'i Open Space Program — 2007 Public Input Process

Public Meetings

Each year, the County of Kauai Planning Department and the Open Space Commission ask Kauai residents for their input in setting priorities for public access, open space, and natural resource preservation on Kauai. Several public meetings are held around the island to provide a forum for this process.

In July, 2007, six public meetings will be held around Kauai—in Koloa, Lihue, Hanalei, Waimea, Kapaa, and Kilauea. The meetings will present background information on the County's Open Space Program, give meeting participants an opportunity to interact with members of the Open Space Commission, and introduce this year's public input survey.

Public Input Survey

On July 16, 2007, the Open Space Program will launch the County of Kauai 2007 Public Access / Open Space Survey. It will be conducted primarily as an online, internet-based survey at:

www.Kauai.gov/OpenSpace

For people who prefer them, an equivalent paper version of the survey will be available at the public meetings, by download from the web site, or from the Planning Department.



Open Space Program Background

On November 5, 2002, Kauai voters approved an amendment to the County Charter that established the "Public Access, Open Space, Natural Resources Preservation Fund" and stipulated that each year a minimum of one half of one percent of the County's certified real property taxes would be deposited into the fund.

The charter amendment further specified that the fund would be used to acquire lands or property entitlements for the following purposes:

- Public outdoor recreation and education, including access to beaches and mountains;
- Preservation of historic or culturally important land areas and sites;
- 3. Protection of significant habitats or ecosystems, including buffer zones;
- Preserving forests, beaches, coastal areas, and agricultural lands;
- Protecting watershed lands to preserve water quality and water supply;
- Conserving land in order to reduce erosion, floods, landslides, and runoff;
- Improving disabled and public access to, and enjoyment of, public land and open space; and
- 8. Acquiring disabled and public access to public land and open space.

On December 15, 2003, as the charter amendment directed, the County Council enacted Ordinance 812 to establish procedures for the administration and priorities for the expenditure of the fund. The ordinance also established a ninemember advisory commission, the "Public Access,



Open Space, and Natural Resources Preservation Fund Commission," and attached it administratively to the Planning Department.

The Commission and Planning Department are charged with the task of developing an annual list of recommended priorities of lands or property entitlements to be acquired or for the funding of projects directly related to the

act, and to incorporate a countywide community input process into development of this annual list.

The amendment to the County Charter, along with passage of Ordinance 812, expresses Kauai residents' desire that the island's special heritage sites and experiences will be preserved, the environment protected, and recreation and access opportunities for all of the people will be enhanced and protected for all time.

2007 Public Input Meeting Schedule				
<u>Day</u>	<u>Date</u>	<u>Time</u>	<u>Place</u>	
Tuesday	July 17	7:30pm to 9:00pm	Koloa Elementary School Cafeteria	
Thursday	July 19	7:30pm to 9:00pm	Lihue Civic Center, Piikoi Building, Rooms A & B	
Monday	July 23	7:30pm to 9:00pm	Hanalei Community Center	
Wednesday	July 25	7:30pm to 9:00pm	Waimea Neighborhood Center	
Monday	July 30	7:30pm to 9:00pm	Kapaa Middle School Cafeteria	
Tuesday	July 31	7:30pm to 9:00pm	Kilauea Neighborhood Center	

Appendix H

Survey Questionnaire

KAUA'I OPEN SPACE / PUBLIC ACCESS OPINION SURVEY

Kauai County Government: Open Space Commission

Introduction

Kauai's Public Access, Open Space, & Natural Resources Preservation Fund Commission is charged with seeking public input to prepare an annual list of priority projects to be considered for funding by the Kauai County Council. This survey is one way we gather public input. Thank you for your participation in this important public process!

Den	nogra	aphic Information						
Plea	se an	swer the following questions about yourself:						
1.	Are	you a resident of Kauai or a visitor to Kauai?						
		I am a part-year resident of Kauai.						
		I am currently a visitor to Kauai. (Skip to que	stion	3.)				
		I am not a resident of Kauai, and I am not currently a visitor to Kauai, but I have past Kauai experience. (Please explain then skip to question 3.)						
2.		u are a part-year resident, how much of the ye 25% or less (up to 3 months) 26% to 50% (more than 3 months, up to 6 months to 75% (more than 6 months, up to 9 months)	onths)					
	greater than 75% (more than 9 months, less than 12 months)							
3.	com	ere is your primary place of residence? If munity or area in which your residence is loc se check "other" and specify where it is in the because of the contract of the second se	ated.	If your primary residence is not on Kauai,				
		Barking Sands (PMRF)		Puhi - Lihue - Hanamaulu				
		Kalaheo - Lawai - Omao		Wailua - Kapaa				
		Kekaha - Waimea		Anahola - Kilauea				
		Hanapepe - Eleele		Princeville - Hanalei - Haena				
		☐ Koloa - Poipu ☐ Other						

Open Space Fund Priority Projects

Each year, a portion of Kauai's property taxes are dedicated to Kauai's "Open Space Fund." By ordinance, this fund is to be used to acquire lands or easements for land conservation on Kauai for the following purposes:

- Public outdoor recreation and education, including access to beaches and mountains;
- (2) Preservation of historic or culturally important land areas and sites;
- (3) Protection of significant habitats or ecosystems, including buffer zones;
- (4) Preserving forests, beaches, coastal areas, and agricultural lands;
- (5) Protecting watershed lands to preserve water quality and water supply;
- (6) Conserving land in order to reduce erosion, floods, and landslides;
- (7) Improving disabled and public access to, and enjoyment of, public land and open space;
- (8) Acquiring disabled and public access to public land and open space.

If you would like to suggest trails, parcels, land areas, beach accesses, etc., that you feel the County should acquire, please answer the questions in this section.

You may enter up to five suggestions. If you have more than five, make copies of these pages or attach additional pages providing as much information as you can.

When you are finished with this section, please continue with the public access experience section on page 5.

Acquisition Suggestion #1 (or skip to "public access experience" section on page 5)						
Name of trail, parcel, land area, beach access, etc:						
Other names it may be known by:						
Location (as much information as you can provide, such as address, road names, property owners, landmarks, tax map key or TMK numbers if known, etc.):						
Which of the following purposes would acquisition of this t (Check all that apply.)	rail, parcel, land area, beach access, etc., satisfy?					
Public outdoor recreation and education, including access to beaches and mountains.	☐ Public outdoor recreation and education, including access ☐ Protecting watershed lands to preserve water quality and					
 Preservation of historic or culturally important land areas and sites. 	☐ Conserving land in order to reduce erosion, floods, and landslides.					
☐ Protection of significant habitats or ecosystems, including buffer zones.	☐ Improving disabled and public access to, and enjoyment of, public land and open space.					
☐ Preserving forests, beaches, coastal areas, and agricultural lands.	Acquiring disabled and public access to public land and open space.					
If you would like to provide more information about your suggestion, please do it here:						

Open Space Fund Priority Projects (continued...)

Acquisition Suggestion #2 (or skip to "public acces	ss experience" section on page 5)			
Name of trail, parcel, land area, beach access, etc:				
Other names it may be known by:				
Location (as much information as you can provide, such as address, road names, property owners, landmarks, tax map key or TMK numbers if known, etc.):				
Which of the following purposes would acquisition of this t (Check all that apply.)	rail, parcel, land area, beach access, etc., satisfy?			
Public outdoor recreation and education, including access to beaches and mountains.	 Protecting watershed lands to preserve water quality and water supply. 			
 Preservation of historic or culturally important land areas and sites. 	Conserving land in order to reduce erosion, floods, and landslides.			
Protection of significant habitats or ecosystems, including buffer zones.	 Improving disabled and public access to, and enjoyment of, public land and open space. 			
Preserving forests, beaches, coastal areas, and agricultural lands.	Acquiring disabled and public access to public land and open space.			
If you would like to provide more information about your s	uggestion, please do it here:			
Acquisition Suggestion #3 (or skip to "public acces				
(or only to public decore	ss experience" section on page 5)			
Name of trail, parcel, land area, beach access, etc:	, - ,			
, , ,				
Name of trail, parcel, land area, beach access, etc:				
Name of trail, parcel, land area, beach access, etc: Other names it may be known by: Location (as much information as you can provide, such a				
Name of trail, parcel, land area, beach access, etc: Other names it may be known by: Location (as much information as you can provide, such a	s address, road names, property owners, landmarks, tax			
Name of trail, parcel, land area, beach access, etc: Other names it may be known by: Location (as much information as you can provide, such a map key or TMK numbers if known, etc.): Which of the following purposes would acquisition of this t	as address, road names, property owners, landmarks, tax rail, parcel, land area, beach access, etc., satisfy? Protecting watershed lands to preserve water quality and			
Name of trail, parcel, land area, beach access, etc: Other names it may be known by: Location (as much information as you can provide, such a map key or TMK numbers if known, etc.): Which of the following purposes would acquisition of this t (Check all that apply.) Public outdoor recreation and education, including access	rail, parcel, land area, beach access, etc., satisfy?			
Name of trail, parcel, land area, beach access, etc: Other names it may be known by: Location (as much information as you can provide, such a map key or TMK numbers if known, etc.): Which of the following purposes would acquisition of this t (Check all that apply.) Public outdoor recreation and education, including access to beaches and mountains Preservation of historic or culturally important land areas	rail, parcel, land area, beach access, etc., satisfy? Protecting watershed lands to preserve water quality and water supply. Conserving land in order to reduce erosion, floods, and landslides. Improving disabled and public access to, and enjoyment			
Name of trail, parcel, land area, beach access, etc: Other names it may be known by: Location (as much information as you can provide, such a map key or TMK numbers if known, etc.): Which of the following purposes would acquisition of this t (Check all that apply.) Public outdoor recreation and education, including access to beaches and mountains Preservation of historic or culturally important land areas and sites Protection of significant habitats or ecosystems, including	rail, parcel, land area, beach access, etc., satisfy? Protecting watershed lands to preserve water quality and water supply. Conserving land in order to reduce erosion, floods, and landslides.			
Name of trail, parcel, land area, beach access, etc: Other names it may be known by: Location (as much information as you can provide, such a map key or TMK numbers if known, etc.): Which of the following purposes would acquisition of this to (Check all that apply.) Public outdoor recreation and education, including access to beaches and mountains Preservation of historic or culturally important land areas and sites Protection of significant habitats or ecosystems, including buffer zones Preserving forests, beaches, coastal areas, and	as address, road names, property owners, landmarks, tax arail, parcel, land area, beach access, etc., satisfy? Protecting watershed lands to preserve water quality and water supply. Conserving land in order to reduce erosion, floods, and landslides. Improving disabled and public access to, and enjoyment of, public land and open space. Acquiring disabled and public access to public land and open space.			
Name of trail, parcel, land area, beach access, etc: Other names it may be known by: Location (as much information as you can provide, such a map key or TMK numbers if known, etc.): Which of the following purposes would acquisition of this to (Check all that apply.) Public outdoor recreation and education, including access to beaches and mountains Preservation of historic or culturally important land areas and sites Protection of significant habitats or ecosystems, including buffer zones Preserving forests, beaches, coastal areas, and agricultural lands.	as address, road names, property owners, landmarks, tax arail, parcel, land area, beach access, etc., satisfy? Protecting watershed lands to preserve water quality and water supply. Conserving land in order to reduce erosion, floods, and landslides. Improving disabled and public access to, and enjoyment of, public land and open space. Acquiring disabled and public access to public land and open space.			

Open Space Fund Priority Projects (continued...)

Acquisition Suggestion #4 (or skip to "public access	ss experience" section on page 5)			
Name of trail, parcel, land area, beach access, etc:				
Other names it may be known by:				
Location (as much information as you can provide, such a map key or TMK numbers if known, etc.):	as address, road names, property owners, landmarks, tax			
Which of the following purposes would acquisition of this t (Check all that apply.)	rail, parcel, land area, beach access, etc., satisfy?			
☐ Public outdoor recreation and education, including access to beaches and mountains.	Protecting watershed lands to preserve water quality and water supply.			
☐ Preservation of historic or culturally important land areas and sites.	☐ Conserving land in order to reduce erosion, floods, and landslides.			
☐ Protection of significant habitats or ecosystems, including buffer zones.	Improving disabled and public access to, and enjoyment of, public land and open space.			
☐ Preserving forests, beaches, coastal areas, and agricultural lands.	Acquiring disabled and public access to public land and open space.			
If you would like to provide more information about your se	uggestion, please do it here:			
Acquisition Suggestion #5 (or skip to "public access	ss experience" section on page 5)			
Acquisition Suggestion #5 (or skip to "public access Name of trail, parcel, land area, beach access, etc:				
Name of trail, parcel, land area, beach access, etc:				
Name of trail, parcel, land area, beach access, etc: Other names it may be known by: Location (as much information as you can provide, such a				
Name of trail, parcel, land area, beach access, etc: Other names it may be known by: Location (as much information as you can provide, such a	as address, road names, property owners, landmarks, tax			
Name of trail, parcel, land area, beach access, etc: Other names it may be known by: Location (as much information as you can provide, such a map key or TMK numbers if known, etc.): Which of the following purposes would acquisition of this t (Check all that apply.) Public outdoor recreation and education, including access	as address, road names, property owners, landmarks, tax trail, parcel, land area, beach access, etc., satisfy? Protecting watershed lands to preserve water quality and			
Name of trail, parcel, land area, beach access, etc: Other names it may be known by: Location (as much information as you can provide, such a map key or TMK numbers if known, etc.): Which of the following purposes would acquisition of this t (Check all that apply.) Public outdoor recreation and education, including access to beaches and mountains. Preservation of historic or culturally important land areas	as address, road names, property owners, landmarks, tax trail, parcel, land area, beach access, etc., satisfy?			
Name of trail, parcel, land area, beach access, etc: Other names it may be known by: Location (as much information as you can provide, such a map key or TMK numbers if known, etc.): Which of the following purposes would acquisition of this t (Check all that apply.) Public outdoor recreation and education, including access to beaches and mountains.	as address, road names, property owners, landmarks, tax trail, parcel, land area, beach access, etc., satisfy? Protecting watershed lands to preserve water quality and water supply. Conserving land in order to reduce erosion, floods, and landslides. Improving disabled and public access to, and enjoyment			
Name of trail, parcel, land area, beach access, etc:Other names it may be known by:	as address, road names, property owners, landmarks, tax trail, parcel, land area, beach access, etc., satisfy? Protecting watershed lands to preserve water quality and water supply. Conserving land in order to reduce erosion, floods, and landslides.			
Name of trail, parcel, land area, beach access, etc:Other names it may be known by:	as address, road names, property owners, landmarks, tax trail, parcel, land area, beach access, etc., satisfy? Protecting watershed lands to preserve water quality and water supply. Conserving land in order to reduce erosion, floods, and landslides. Improving disabled and public access to, and enjoyment of, public land and open space. Acquiring disabled and public access to public land and open space.			
Name of trail, parcel, land area, beach access, etc:Other names it may be known by:	as address, road names, property owners, landmarks, tax arail, parcel, land area, beach access, etc., satisfy? Protecting watershed lands to preserve water quality and water supply. Conserving land in order to reduce erosion, floods, and landslides. Improving disabled and public access to, and enjoyment of, public land and open space. Acquiring disabled and public access to public land and open space.			

Public Access Experience

In addition to your suggestions about which trails, parcels, land areas, or beach accesses should be acquired with the Open Space Fund, we are interested in your experience using Kauai's existing public accesses and public lands.

Have you or your family ever been prevented or restricted from using Kauai's public lands or resources, including trails, access ways, beaches, upland areas, cultural sites, or parks or park facilities? If so, please provide details about these experiences in this section.

You may enter details on up to five places in which your use was prevented or restricted. If you have more than that, you may make copies of these pages or attach additional pages providing as much information as you can.

When you are finished with this section, please continue with the opinions section on page 8.

Prevented or Restricted Use #1 (or skip to "opinions" section on page 8)					
Name of trail, site, beach, etc:					
Other names it may be known by:					
Location (as much information as you can provide, such as address, road names, property owners, landmarks, tax map key or TMK numbers if known, etc.):					
How was your use of the trail, site, beach, etc., pro	How was your use of the trail, site, beach, etc., prevented or restricted? (Check all that apply.)				
☐ Lack of existing access route.	☐ Inaccessible to people with disabilities or special needs.				
☐ Area posted as closed.	☐ Turned away by property owner or manager.				
☐ No longer accessible due to construction or	☐ Trail not maintained, overgrown.				
l <u>—</u>	development. Fenced off, gated, blocked by rocks, etc.				
│	☐ Hazardous, unsafe trail. ☐ Lack of available parking.				
☐ Other:					
If you would like to provide more detail, please do it here:					







Public Access Experience (continued...)

Prevented or Restricted Use #2 (or skip to "opinions" section on page 8)				
Name of trail, site, beach, etc:				
Other names it may be known by:				
Location (as much information as you can provide, such as address, road names, property owners, landmarks, tax map key or TMK numbers if known, etc.):				
How was your use of the trail, site, beach, etc., prevented or restricted? (Check all that apply.)				
☐ Lack of existing access route.	☐ Inaccessible to people with disabilities or special needs.			
☐ Area posted as closed.	☐ Turned away by property owner or manager.			
□ No longer accessible due to construction or	☐ Trail not maintained, overgrown.			
development.	☐ Fenced off, gated, blocked by rocks, etc.			
☐ Hazardous, unsafe trail.	☐ Lack of available parking.			
☐ Other:	· -			
If you would like to provide more detail, please do it	here:			
Prevented or Restricted Use #3 (or skip to "or	pinions" section on page 8)			
	pinions" section on page 8)			
Name of trail, site, beach, etc:	, ,			
Name of trail, site, beach, etc: Other names it may be known by:				
Name of trail, site, beach, etc: Other names it may be known by: Location (as much information as you can provide, s				
Name of trail, site, beach, etc: Other names it may be known by: Location (as much information as you can provide, s	such as address, road names, property owners, landmarks, tax			
Name of trail, site, beach, etc: Other names it may be known by: Location (as much information as you can provide, s map key or TMK numbers if known, etc.):	ented or restricted? (Check all that apply.)			
Name of trail, site, beach, etc: Other names it may be known by: Location (as much information as you can provide, s map key or TMK numbers if known, etc.): How was your use of the trail, site, beach, etc., prev	ented or restricted? (Check all that apply.)			
Name of trail, site, beach, etc:	ented or restricted? (Check all that apply.) Inaccessible to people with disabilities or special needs.			
Name of trail, site, beach, etc:	ented or restricted? (Check all that apply.) Inaccessible to people with disabilities or special needs. Turned away by property owner or manager.			
Name of trail, site, beach, etc:	ented or restricted? (Check all that apply.) Inaccessible to people with disabilities or special needs. Turned away by property owner or manager. Trail not maintained, overgrown.			
Name of trail, site, beach, etc:	ented or restricted? (Check all that apply.) Inaccessible to people with disabilities or special needs. Turned away by property owner or manager. Trail not maintained, overgrown. Fenced off, gated, blocked by rocks, etc.			
Name of trail, site, beach, etc:	ented or restricted? (Check all that apply.) Inaccessible to people with disabilities or special needs. Turned away by property owner or manager. Trail not maintained, overgrown. Fenced off, gated, blocked by rocks, etc. Lack of available parking.			
Name of trail, site, beach, etc:	ented or restricted? (Check all that apply.) Inaccessible to people with disabilities or special needs. Turned away by property owner or manager. Trail not maintained, overgrown. Fenced off, gated, blocked by rocks, etc. Lack of available parking.			

Public Access Experience (continued...)

Prevented or Restricted Use #4 (or skip to "opinions" section on page 8)				
Name of trail, site, beach, etc:				
Other names it may be known by:				
Location (as much information as you can provide, such as address, road names, property owners, landmarks, tax map key or TMK numbers if known, etc.):				
How was your use of the trail, site, beach, etc., prev	/ented or restricted? (Check all that apply.)			
☐ Lack of existing access route.	☐ Inaccessible to people with disabilities or special needs.			
☐ Area posted as closed.	☐ Turned away by property owner or manager.			
☐ No longer accessible due to construction or	☐ Trail not maintained, overgrown.			
development.	☐ Fenced off, gated, blocked by rocks, etc.			
Hazardous, unsafe trail.	☐ Lack of available parking.			
Other:				
If you would like to provide more detail, please do it	: here:			
	<u> </u>			
Prevented or Restricted Use #5 (or skip to "or	pinions" section on page 8)			
Name of trail, site, beach, etc:				
Other names it may be known by:				
	such as address, road names, property owners, landmarks, tax			
How was your use of the trail, site, beach, etc., prev	vented or restricted? (Check all that apply.)			
☐ Lack of existing access route.	☐ Inaccessible to people with disabilities or special needs.			
☐ Area posted as closed.	☐ Turned away by property owner or manager.			
☐ No longer accessible due to construction or	☐ Trail not maintained, overgrown.			
development.	☐ Fenced off, gated, blocked by rocks, etc.			
☐ Hazardous, unsafe trail.	☐ Lack of available parking.			
☐ Other:	•			
If you would like to provide more detail, please do it here:				

Please share your opinions with us regarding public access, open space, and natural resources preservation on Kauai.

How strongly do you agree or disagree with each of the following statements? (Please indicate by marking "x" in the appropriate boxes.)	Disagree Strongly	Disagree Somewhat	No Opinion / Don't Know	Agree Somewhat	Agree Strongly
Having access to Kauai's <i>mountain areas</i> is important to me.					
Today, I am satisfied with the amount of access I have to Kauai's <i>mountain areas</i> .					
I am confident that access to Kauai's <i>mountain areas</i> will be protected for future generations.					
Having access to Kauai's <i>beaches</i> is important to me.					
Today, I am satisfied with the amount of access I have to Kauai's beaches.					
I am confident that access to Kauai's <i>beaches</i> will be protected for future generations.					
Protecting Kauai's <i>open spaces</i> is important to me.					
Today, I am satisfied with the amount of <i>open space</i> on Kauai.					
I am confident that Kauai's <i>open spaces</i> will be protected for future generations.					
Protecting Kauai's <i>natural resources</i> is important to me.					
Today, I am satisfied that Kauai's <i>natural resources</i> are being protected.					
I am confident that Kauai's <i>natural resources</i> will be protected for future generations.					
Protecting Kauai's <i>cultural sites</i> is important to me.					
Today, I am satisfied that Kauai's <i>cultural sites</i> are being protected.					
I am confident that Kauai's <i>cultural sites</i> will be protected for future generations.					

On a scale of 1 to 5, how important is each of the following to you? (Please indicate by marking "x" in the appropriate boxes.)

Not at all Extremely the appropriate boxes.) important important 1 2 4 5 Access to the mountains Preserving beaches Preservation of historic or cultural lands/sites Public outdoor education Conserving land to reduce erosion, floods, & landslides Preserving forests Access to beaches Acquiring access to public land & open space Public outdoor recreation areas Preserving coastal areas Improving access to public land & open space Protection of significant habitats/ecosystems Protecting watershed lands Preserving agricultural lands

Comments
Do you have any further input or comments you would like to share with us? If so, please do it here:
Optional Contact Information
Providing us with your contact information is strictly voluntary. If you choose to give us this information, we will respect your privacy and not share it with anyone else.
First Name
Last Name
If we have questions about any of your responses, may we call you? If yes, please provide your phone number.
Phone
If you provide your email address, we will send you a brief summary of the survey results once they are compiled.
Email Address

Mahalo!

Please return this survey form to the Kauai Planning Department located in the Lihue Civic Center next to the Driver's License windows, drop it off at your local neighborhood center, or mail it to:

Open Space Program c/o Kauai Planning Department Kapule Building, Suite A473 4444 Rice Street Lihue, HI 96766

Thank you very much for your time. Responses to this survey will help shape Kauai's public access, open space, and natural resource preservation policies.