# COUNTY OF KAUA'I PUBLIC ACCESS, OPEN SPACE & NATURAL RESOURCES PRESERVATION FUND COMMISSION

# 2015 REPORT TO THE KAUA'I COUNTY COUNCIL AND MAYOR BERNARD CARVALHO, JR.

INCLUDING RECOMMENDATIONS FOR PRIORITY PROJECTS TO BE CONSIDERED FOR FUNDING



**March 2016** 

# COUNTY OF KAUA'I PUBLIC ACCESS, OPEN SPACE & NATURAL RESOURCES PRESERVATION FUND COMMISSION

### 2015 REPORT TO THE KAUA'I COUNTY COUNCIL AND MAYOR BERNARD CARVALHO, JR.

### March 2016

Prepared by:
County of Kaua'i
Public Access, Open Space & Natural Resources
Preservation Fund Commission

Pat Gegen, Chair
Joseph Figaroa, Vice Chair
Randall Blake
Teddy Blake
Linda Dela Cruz
Dorothea Hayashi
Jet Jasper
Shaylyn Kimura
Karen Ono

Administrative Support: Planning Department Staff

# **TABLE OF CONTENTS**

Ex	ecutive	Summary1
1.	1A. 1B. 1C. 1D.	am Background
2.	Recom	nmendations for Acquisition Utilizing the Fund7
3.		015 Public Input Process15 Public Input Opportunities
Аp	pendic	es
	Α.	Charter Amendment
	B.	Ordinance 812
	C.	Ordinance 925
	D.	Ordinance 936
		Ordinance 986
	F.	
	G.	Island Map indicating all Acquisition Recommendations
	Н.	2014 East/West Fieldtrips & 2015 South/West Field Trips
	l.	Current and Prior Year's Priority Recommendations
	J.	2015 Survey Questionnaire

# **Executive Summary**

### **Program Background**

The Public Access, Open Space, and Natural Resources Preservation Fund (Fund), was established in 2002 by County Charter Amendment. The Fund receives a minimum of one-half of one percent (0.5%) of Kauai's annual certified real property taxes. Ordinance No. 936, enacted in 2012, sets aside one point five percent (1.5%) of the certified real property taxes. Ordinance No. 986 in 2015 decreased the amount set aside back to the minimum 0.5%. The Fund accumulates and can neither lapse nor be utilized for other purposes. Additionally, no more than five percent (5%) of the Fund may be used for administrative purposes. Purposes for which the Fund can be used are outlined in the Charter Amendment, which is attached in the Appendices.

### Status of the Fund

The fund's balance for Fiscal Year 2015-2016 is \$5,487,970.

### **Commission Recommendations**

The Public Access, Open Space, and Natural Resources Preservation Fund Commission (Commission) in previous annual reports recommended the acquisition of fee interests or other property rights for various properties utilizing the Fund. The properties were listed in priority order and any action to be taken was left to the County Council or the Mayor's Office.

In 2012 with the passage of Ordinance No. 925, the Commission implemented a new process in an attempt to clearly articulate the acquisition process for selected Commission recommendations whether for purchasing properties or acquiring accesses and easements. This new process involves the preparation of dossiers that outlined a proposed strategy for following through with the Commission's recommendations. While a few draft dossiers were discussed and prepared, only one dossier has been submitted to the County Council for consideration. The Commission approved the dossier for access to Kukui'ula Bay through the former Hoban property in the Kōloa District. (On November 17, 2011 the dossier for appraisal purposes was forwarded to the council and approved. The dossier recommending acquisition was transmitted January 13, 2014 to the Planning Department who forwarded it to the County Council for consideration in April of 2015.)

The Commission will utilize the dossier process moving forward and discussions are currently ongoing between the Planning Department and the Commission regarding the rules around the process to make it more efficient and include more accountability throughout the process. The dossier process will enable the Commission to recommend immediate action to the County Council and Mayor's Office after the Commission does all the necessary due diligence and appraisals for the proposed acquisition.

# Priority Properties in the Dossier Process and Brief Description of Current Status:

 Access to Kukui'ula Bay through the former Hoban property (Originally recommended in 2005, Koloa District) STATUS: Presented to County Council by Planning Director Michael Dahilig in April 2015. Awaiting their decision.

# Current properties previously discussed but "on-hold" (Ordered by Original Recommendation Date):

- Kauapea Beach Access (Originally recommended in 2005, Hanalei District)
   STATUS: Negotiation have been ongoing with the landowner but currently stalled citing personal matters delaying resolution until further notice.
- Pāpa'a Bay Beach Access (Originally recommended in 2005, Kawaihau District)
   STATUS: Pāpa'a Bay currently has two beach accesses that are open to the public therefore no further actions to be taken by the Commission.
- Salt Pond Beach Park Buffer Area for Protection of Hanapēpē Salt Pans (Originally recommended in 2007, Waimea District)
   STATUS: Will be part of the Mayor's 2020 vision and park general plan. No further actions to be taken by the Commission.
- Kahoa o Kaneiolouma Preservation Area Expansion (South) (Originally recommended in 2007 as Kaneiolouma Heiau Complex, Kōloa District) STATUS: Nonprofit organization Hui Mālama o Kaneiolouma has been the steward of this expansion project and negotiations with the land owners. They will keep the Commission abreast of all matters at such time land acquisition action is ready to move forward. Until that time, this project will remain in "on-hold" status.
- Restoration and Expansion of Shoreline Access, Lāwa'i Kai to Port Allen (Originally recommended in 2010, Kōloa District)
   STATUS: The Commission is aware of discussion between the community and Kaua'i Coffee Company (landowner). Keeping on the list and will participate if needed.
- Kaluanono and Halulu Fishpond Access Waipa (Originally recommended in 2015, Hanalei District)
   STATUS: Nonprofit organizations The Trust for Public Lands and Waipa Foundation seeking funding of purchasing two kuleana properties in Waipa. Kaluanono and Halulu Fishpond access. These parcels are currently for

- sale and the purchase is critical to the restoring the entire ahupuaa to this thriving place that feeds the community both physically and culturally.
- Wahi Pana at Kiahuna, (Originally recommended in 2015, Kōloa District) STATUS: Partnering with Hawaiian Islands Land Trust for land acquisition action or conservation easement noting Malama Kōloa as the stewards as this area is archeological designated parcel for restoration.
- Alekoko Fish Ponds (Originally recommended in 2015, Līhu'e District)
   STATUS: Restoration currently ongoing by nonprofit organization Malama of Huleia.

## Properties previously discussed but no longer active:

- Evslin Property, Kekaha (Originally recommended in 2007, Waimea District) STATUS: The Commission determined that even with the consideration of a willing land owner, the properties purchase price, history, its location to the ocean and sea level rise, that it could not support this acquisition.
- Kaakaaniu Beach Access (Originally recommended in 2009, Hanalei District) STATUS: Kaakaaniu, aka Larsen's Beach currently has two (2) County owned beach accesses that are open to the public therefore no further actions to be taken by the Commission.
- Proposed Piwai (Ōma'o) Recreation Area (Originally recommended in 2010, Kōloa District)

**STATUS:** Nonprofit organizations Kaua'i Motorcycle Club (KMXA) and Garden Island Motorcycle Club were successful in partnering and negotiating with the landowner a long term land use arrangements and all the terms that the organization was hoping for.

### Other Activities:

The Commission made site visits to both the South and West areas of the island on Thursday, February 12, 2015. Properties visited include:

- CGB/Evslin Property
- Salt Pond Beach Park
- Ōma'o Property (TMK: 4-2-7-004-002)
- Lāwa'i Kai Beach (Allerton's)
- Wahi pana eha (TMK: 4-2-8-031-199)
- Kaneiouluma Heiau Complex Po'ipū Beach Park (Nukumoi Surf Shop)

### 2014 - 2015 Public Input Process

The Commission provided opportunities for public input during 2014 – 2015 through:

- Regular Commission Meetings
- 2015 public meetings held at Kekaha Neighborhood Center, Hanapepe Library, Kapaa Library and Kilauea Neighborhood Center. These public meetings were part of the normal Community Association meetings held throughout Kauai Public survey which began on September 1, 2015 through October 31, 2015. Surveys were also available on the web page, public libraries and neighborhood centers during this period.

Sixty (60) people attended the combination community/public meetings, sixty six (66) online surveys were submitted, and about fifteen (25) people attended regular Commission meetings.

### 2014 - 2015 Commissioner Positions

The Commission's 9 positions are currently filled.

# 1. Program Background

### 1.A. 2002 Charter Amendment and the Open Space Fund

On November 5, 2002, Kaua'i voters passed an amendment to the Kaua'i County Charter creating the Fund. The amendment specified that the Fund would receive a minimum of one-half of one percent (0.5%) of Kaua'i's certified real property taxes each year for purchasing or otherwise acquiring lands or property entitlements in the County of Kaua'i. As noted above, the Fund now receives one point five percent (1.5%) of the certified real property taxes given the County Council's enactment of Ordinance No. 936¹. Ordinance No. 986 in 2015 decreased the amount set aside back to the minimum 0.5%. The Charter Amendment also stipulated that any balance remaining in the fund at the end of the fiscal year "shall not lapse, but shall remain in the fund, accumulating from year to year." The amendment also directed the County Council to "by ordinance establish procedures for the administration and priorities for the expenditure of moneys" in the Fund.

Purposes, for which the Fund can be used, as well as the full scope of the Fund, are outlined in the Charter Amendment, a copy of which is attached in the Appendices.

# 1.B. Ordinance No. 812 and the Open Space Commission

On December 8, 2003, the Kaua'i County Council fulfilled its obligation under the Charter to define the procedures for administering and spending monies in the Fund by passing Ordinance No. 812², which is attached in the Appendices. The Ordinance established a "fund advisory commission" known as the Public Access, Open Space, and Natural Resources Preservation Fund Commission to solicit public input and work with the Planning Department to develop an annual list of priority projects to be considered for funding.

The Commission, more commonly known as the "Open Space Commission," was officially formed in September 2004. It is made up of four Mayor-appointed members, four County Council-appointed members, and one member appointed by the eight commissioners. Six of the nine commissioners represent specific geographic areas of Kaua'i (Waimea-Kekaha, Hanapēpē-'Ele'ele, Kōloa-Po'ipū-Kalāheo, Līhu'e-Hanamā'ulu, Kapa'a-Wailua and Anahola-Hā'ena, and three serve "at large."

5

<sup>&</sup>lt;sup>1</sup> Ordinance No. 936 was signed into law by Mayor Bernard P. Carvalho Jr. on December 14, 2012.

<sup>&</sup>lt;sup>2</sup> Ordinance No. 812 was signed into law by Mayor Bryan J. Baptiste on December 15, 2003.

### 1.C. Historical Perspective

The recommendations of the Commission were originally formulated and submitted annually to the County Council and Mayor's Office between 2005 through 2015. These recommendations resulted from:

- Many hours of meetings
- Input and discussions with members of the public
- Analysis of data collected from public surveys and public meetings
- Study of a wide range of topics relevant to open space preservation and public access protection; and
- Efforts and cooperation of Commissioners, program staff, other Administration officials

### 1.D. Ordinance No. 925 and the Open Space Commission

Ordinance No. 925³and its passage proved to be quite an accomplishment and a big leap forward for the Commission as the idea and formulation was first introduced in 2009. As sited in the Commissions 2011 Report this is their "Call to Action" as this ordinance expands the scope of duties of the Commission and improves its operational efficiencies bringing the scope of their duties in alignment with the expectations and needs of the people of Kaua'i. 2013 is the first year in which a biennial report is being presented to the County Council and Mayor's Office. This report is different than previous reports as it is a compilation of work inprogress by the Commission. The properties and accesses identified will continue to be analyzed and worked on within the framework of the dossier process and recommendations will be made to the County Council when appropriate.

# 1.E. Ordinance No. 986 and the Open Space Fund

Ordinance No. 986<sup>4</sup> and its passage proved to be quite a disappointment. After previous councils and the administration showed their support of Open Space acquisition by increasing the fund above the minimum the current council decreased the amount back to the minimum required by the original Charter Amendment.

<sup>&</sup>lt;sup>3</sup> Ordinance 925 was signed into law by Mayor Bernard P. Carvalho Jr. on April 5, 2012.

<sup>&</sup>lt;sup>4</sup> Ordinance 986 was signed into law by Mayor Bernard P. Carvalho Jr. on May 7, 2015.

# 2. Recommendations for Acquisition Using the Fund

The primary responsibility of the Commission is to present to the County Council and the Mayor's Office a biennial list of priority projects for acquisition.

In addition to the recommendations listed below, the appendices contain property abstracts with diagrams/photos of the properties identified in this part.

## **Current Properties in the Dossier Process –**

### Access to Kukui'ula Bay through Former Hoban Property (Kōloa District)

Current Dossier Progress: The Planning Department initiated a third-party consultant to provide an appraisal of the estimated value of the proposed easement, which has been provided to the Commission. However, the landowner engaged its own appraiser whose appraised value is approximately eight (8) times higher in value. In an effort to be prudent with the Open Space Funds the Commission felt it necessary to look at other potential options given the landowner's representatives indicated they are not willing to convey an easement for pedestrian access. The following is commentary from the Commission's status report on the subject property:

This proposal is to acquire a pedestrian shoreline access over an existing drainage easement on the former Hoban property. This existing County of Kaua'i drainage easement at this location was traditionally used by local residents to access the shoreline for gathering rights and outdoor recreation. In 1995, the property owner constructed a wall which blocked any access. This access would provide the only safe pedestrian transit to the shoreline between Kukui'ula Harbor and Spouting Horn.

The Fund could supplement, if necessary, the funds provided by conditions of Ordinance PM-2004-370 relating to Zoning Designation at Kukuiʻula, Kauaʻi, Section 2.15e(2). Those funds have been provided to the County's Parks and Recreation Department for expansion of Poʻipū Beach Park because no action was taken by the County before 2007, to establish a shoreline easement over a portion of the former Hoban property in Poʻipū, which was the recommendation of the Kōloa Community Association.

# Current properties previously discussed but "on-hold" – (Historical background)

### Kauapea Beach Access (Hanalei District)

Current Dossier Progress: The Planning Department and Office of the County Attorney are actively engaged with the new landowner on issues relative to access to the eastern portion of Kauapea Beach. The Commission has been informed that the Office of the County Attorney and the new landowner's legal team are evaluating options to address parking and trail location to this access. The following commentary is from a prior Commission report:

The Commission continues to be seriously concerned about the lack of public access to Kauapea Beach from the east end. This access is one of many that the Commission has identified from the onset of the Commission's existence. There continues to be high levels of public interest and frustration about lost and unfulfilled promises of public access. Since its first annual report (2005) to the County Council, the Commission has identified a number of unresolved issues related to specific public accesses on Kaua'i. The County Planning Department was responsible in researching this, and had committed to the County Council that a report would be submitted by the end of calendar year 2010.

The lack of public access at Kauapea from the east end has been exacerbated over the intervening years by private landowner actions. The safety of the public during winter ocean swells (associated with using the existing west shoreline access) continues to be one of several concerns about this access.

The Commission reiterates its longstanding concerns about all of the unresolved accesses.

### Papaa Bay Beach Access (Kawaihau District)

Current Dossier Progress: The Commission toured this area in the past year and has requested information regarding the County's Federal District Court case relative to this property and also requested maps of all current accesses to Pāpa'a Bay.

Council resolution 2012-59 has asked the Commission to investigate whether it is feasible to open an additional beach access from the State land on the west and/or the county Pāpa'a Beach Road roadway lot.

# Salt Pond Beach Park Buffer Area for Protection of Hanapēpē Salt Pans (Waimea District)

Current Dossier Progress: This area has garnered interest from both a recreational area and a historical perspective. The Commission has been informed that that is an ongoing process of working with the "salt gathering" families. The Commission will respect the work in progress by the Mayor's Office for the salt pans properties and focus on the property mauka of the beach park as it is currently in agricultural leases through the State. The Commission would like to see a portion of the mauka State property be transferred to the County for potential buffer area. The following are previous concerns as identified in prior reports:

Survey respondents mentioned that nearby Salt Pond Beach Park is already heavily overused so creating a clear buffer zone between the park and the pans along with park expansion is a much needed acquisition.

The termination of Gay and Robinson's long-standing sugar operations provides the opportunity to request termination of a State of Hawai'i Department of Land and Natural Resources annual revocable permit for State-owned lands westward and mauka of the salt pans and beach park and to seek an Executive Order to the County of Kaua'i for public recreational and cultural preservation of the salt pans and potential historical sites. There is an urgency associated with the acquisition of these properties due to a rare window of opportunity to obtain these lands for public purposes.

The culturally significant Hanapēpē Salt Pans continue to be threatened by agricultural runoff and potential contamination. In addition, as the only major public beach park between Poʻipū and Polihale, Salt Pond Beach Park is heavily used requiring expansion westward and mauka.

Funds may be used for the necessary subdivision of State-owned properties and for the acquisition of the private property interests in the beach park expansion area.

These lands could be land-banked for park and preservation purposes.

# Kahoa o Kaneiolouma Preservation Area Expansion (originally recommended as Kaneiolouma Heiau Complex Preservation Area Expansion (South) (Kōloa District)

Current Dossier Progress: The Commission has agreed to utilize a portion of the Fund to assist in the acquisition of the property where the Nukumoi Surf Shop is located. This privately-owned parcel is adjacent to the County-owned and County-

controlled (but State-owned land which was transferred to the County in September 2011). The idea was to reestablish the traditional entrance for the Kaneiolouma Heiau Complex, which has been significant to the island's culture since the 1400's. The public lands are covered under a County of Kaua'i Adopt-A-Park Agreement with Hui Malama O Kaneiolouma for the stewardship of the heiau. However, the Commission has been informed that Hui Malama O Kaneiolouma is currently working on access to the complex through alternative means. The Commission intends to track progress and is willing to re-evaluate the situation if necessary.

Hui Malama O Kaneiolouma has made significant strides with protecting and clearing of this South Side treasure. Great progress and good partnerships have been formed by Hui Malama O Kaneiolouma while restoring the heiau.

# Restoration and Expansion of Shoreline Access, Lāwa'i Kai to Port Allen (Kōloa District)

Current Dossier Progress: Access to Lāwa'i Kai is currently being reevaluated given the recent designation of preservation subzones within the State Land Use Conservation District. The Commission is aware that in January 2007, community members and stakeholders formed the Lāwa'i Kai Citizens Advisory Committee, made up of organizations, businesses, residents, beach users and other interested parties. Furthermore, the Commission respects the Lāwa'i Kai Citizens Advisory Committee's determination that Lāwa'i Kai is a special and sacred place that must be protected, respected and cherished. The Commission intends on reviewing alternatives for limited access to avoid any impacts beach users may have on the natural resources at Lāwa'i Kai. The Commission intends on also reviewing the access protocol instituted by Kaua'i Coffee Company for access to the shoreline from Lāwa'i Kai to Port Allen. The Commission has received continued public support for t shoreline access in this area.

The shoreline area between Lāwa'i Kai and Port Allen is now dominated by coffee cultivation. Public shoreline access along this long stretch of coastline has increasingly become more restricted for fishermen and other shoreline users due to the following reasons:

- The implementation by the landowner of an annual permit application process,
- Imposition of annual revocable permit fees,
- On-site check-in procedures,
- Restricted vehicular access to traditional fishing spots,
- Imposition of no-entry hours during non-harvesting months, and
- Imposition of a 4-month-long no public entry period during harvesting.

This proposal seeks to restore and expand shoreline accesses for fishermen and other coastal users from the Halewili Road along a narrow coastal corridor stretching parallel along the shoreline from Lāwa'i Kai to Port Allen. (2010)

### Kaluanono and Halulu Fishpond Access - Waipa (Hanalei District)

Current Dossier Progress: This parcel was first presented to the Commission at its meeting on April 9, 2015. Nonprofit organizations The Trust for Public Lands and Waipa Foundation. Since its presentation, both organizations have been working diligently with the landowner regarding matters of the properties title history. Land acquisition action is ready to move forward once these matters are cleared.

Through a partnership with community and non-profit organizations, the Commission received an opportunity to serve all. Waipa Foundation along with The Trust for Public Land is seeking support of purchasing two kuleana properties in Waipa, Kaua'i (Hanalei District) – Kaluanono and Halulu Fishpond access which fastens the Waipa Foundation on Kaua'i's North Shore.

Kaluanono, a privately held 1.8 acre property TMK (4) 5-6-004:010; and Halulu Fishpond Access a .25 acre property TMK (4) 5-6-004:017; zoned Agriculture are kuleana in-holdings of the surrounding ahupua'a lands stewarded by Waipa Foundation. Kaluanono is the historic name for the property along Waipa Stream that was traditionally planted in wetland kalo. Halulu Fishpond Access includes the community path to Halulu Fishpond, and part of the fishpond itself. Each year, thousands of students, and attendees of Waipa Foundation's Music and Mango Festival, and Kalo Festival, walk through Halulu Fishpond Access property to learn and enjoy at Halulu Fishpond. These critical properties are for sale, property owner is Waioli Corporation. Waipa Foundation's purchase would fortify the community's ability to achieve its goal of restoring the entire ahupua'a to a thriving place that feeds the community both physically and culturally. A sale to an outside entity with different land use goals could lead to counter results.

Waipa Foundation will own and manage the lands as living learning centers that welcome all who are interested in contributing to the work, while learning about Hawaiian culture and environment (and the relationships between the two) through hands-on experience. Once protected, at Kaluanono one will see the six native wetland birds that currently reside along with stream bank, reopening historic loi kalo (wetland taro patches) fed by the historic auwai (irrigation ditch), and orchard, and a low-impact learning shelter. Community will continue to walk through Halulu Fishpond Access to spend time at the

fishpond and Hanalei Bay. Halulu Fishpond Access will serve as a welcoming gateway to Waipa makai.

### Wahi Pana at Kiahuna, (Kōloa District)

Current Dossier Progress: To purchase this archeological designated parcel. Creating partnerships with Hawaiian Islands Land Trust (HILT) and nonprofit organization Malama Kōloa with the assistance and guidance of Cultural Survey's Hawaii in restoration of this site.

The historic name known as Wahi Pana 'Eha is a 4.86 acre archeological designated parcel located in the Kiahuna area in the ahupua'a of Kōloa (Kōloa Hema). The last cultural survey completed on this site was over 30 years ago, by Cultural Surveys Hawai'i. It is one of the five archeological preserves in the Kiahuna area and the only one still overgrown with koa haole, cactus and other invasive shrubs and grasses. It has been untouched since last surveyed. This parcel made up a portion of the Kōloa field system and features many wahi pana. The field system was a thriving agricultural enterprise for over 500 years. One unique feature is that 100 miles of an 'auwai that irrigated lo'i and other crops and to irrigate the entire 750 acres of the Kōloa hema. This stretched from Lāwa'i Valley to the Kōloa/Weliweli boundary and north up to Waikomo Road. 'Auwai ran on ground level, through lava tubes underground and on aqueducts. This is the only evidence of aqueducts used in all Polynesia.

### Alekoko (Menehune) Fishponds (Līhu'e District)

Current Dossier Progress: To purchase this landmark of a parcel. Nonprofit organization Malama Huleia and their current restoration project for Huleia River and adjacent Alekoko Fishpond and Puali Stream. Their vision and goal is for an improved ainakumuwai that helps local 'ohana re-establish the Huleia as a vital resource for cultural, recreational, educational and sustainable agricultural activities. Eradicate red mangrove, replant with native vegetation, re-establish wildlife habitats, re-establish traditional forms of productivity and revitalize the history and culture of Huleia.

This area comprises of 2 parcels totaling just over 100 acres and privately owned. Acquisition of these parcels are for protection and restoration of the fishpond and to prevent residential development which may impact the historical integrity of this important cultural site. Restoration and preservation of this fishpond might best be accomplished through partnering with local non-profit organizations interested in the cultural, research and educational potential of this site.

# Current properties previously discussed but "no longer active" – (Historical background)

### **Evslin Property (Waimea District)**

Current Dossier Progress: The Commission did a field trip to the property in 2015 and determined that even with the consideration of a willing land owner, the properties purchase price, history, its location to the ocean and sea level rise, that it could not support this acquisition.

This property is bordered to the north of Kaumuali'i Highway in Kekaha with existing residential lots to the west and west, along with a parcel belonging to the State of Hawai'i adjacent to the parcel. This property was first listed as a recommendation on the Open Space Report in 2009. This recommendation for acquisition as one of the last remaining makai vacant properties was discussed and reviewed by the Commission, and due to the current access location approximately 100 feet east of the proposed parcel, it was considered a major liability. The landowner came before the Commission in 2014 as a willing landowner to consider purchase of this privately held parcel for public shoreline access, cultural site protection and preservation of open space.

### Kaakaaniu Beach Access (Larsen's) (Hanalei District)

Current Dossier Progress: The Commission sent a letter to the State of Hawai'i Department of Land and Natural Resources requesting that it provide an update as to whether it intends to identify the alleged historic alaloa. The State replied that they are not prepared to take action to identify the historic trail at the present time. Despite the State's inaction regarding lateral access, the Commission will continue to encourage a resolution to access issues for this area. The Commission recognized that this area garnered the most public commentary relative to preserving vertical and lateral beach access in the Kaakaaniu, Lepeuli, and Waipake ahupuaa.

# Proposed Piwai (Ōma'o) Recreation Area (Kōloa District)

Current Dossier Progress: The Commission previously ranked the proposed Piwai Recreation Area high on its list for acquisition, this property has been put on hold as the non-profits who are utilizing this area have been looking at other alternatives and are actively seeking community partnerships for acquisition of the property.

This property is currently used as a recreational vehicle track (motorcycle, all-terrain vehicle and mountain bike). Non-profit organizations, such as the Kaua'i Motorcycle Club (KMXA) and The Garden Island Motorcycle Club (GIMC, founded in 1946), maintain and sponsor activities in this area. The acquisition of this land would allow these recreational uses to continue in a

safe and environmentally compatible manner with stewardship opportunities by the non-profit organizations.

The Commission recognizes that the closure of off-road trails and prohibition of access to mauka areas over the years has significantly affected many Kaua'i residents in a negative way, including recreational vehicle track users. The availability of this land for a recreational vehicle track would help compensate for this loss. It may also discourage other trails and properties from being used or misused and may reduce on-trail user conflicts and environmental damage.

While the non-profit organizations have used this property as a recreational vehicle track for years, the property has been on the market for sale, thereby jeopardizing the current use if purchased by a party seeking to discontinue the current use.

The acquisition of this sizeable property is compatible with the Commission's continued interest in "Public Hunting Area C" and the upland recreational potentials mauka of Kalāheo and Ōma'o.

# 3. 2014 - 2015 Public Input Process

The Commission is tasked to solicit public input. This chapter summarizes the public input opportunities provided in 2014 - 2015 and the results.

### 3.A. Public Input Opportunities

The following opportunities for public input occurred in 2014 and 2015 and helped in the Commission's deliberations in putting forth its recommendations:

**Regular Commission meetings.** The Commission meets once monthly on the 2<sup>nd</sup> Thursday of the month at duly noticed public meetings in publicly-accessible meeting rooms in the County's Civic Center Complex in Līhu'e. Public comment was allowed during Commission meetings with a specific agenda item or during the announcements segment.

**2015 public meetings.** 2015 public meetings held at Kekaha Neighborhood Center, Hanapepe Library, Kapaa Library and Kilauea Neighborhood Center. These public meetings were part of the normal Community Association meetings held throughout Kauai Public survey which began on September 1, 2015 and continued through October 31, 2015 and also available on the web page, public libraries and neighborhood centers during this period.

Sixty two (62) people attended the public meetings, eighty-two (82) online surveys were submitted and about fifteen (15) people attended regular Commission meetings.

**Public survey.** Each year the Commission looks for ways to improve its mandate of soliciting public input. A paper survey was distributed throughout the island at all public libraries and neighborhood centers. The survey was also available online on the Commission's webpage (<a href="www.kauai.gov/openspacesurvey.com">www.kauai.gov/openspacesurvey.com</a>) available through the Planning Department.

The survey period for both paper and online surveys was September 1 through October 31, 2015. However, the Commission intends to reevaluate the online survey and the timeframe for submissions.

The Commission received a total of sixty- six (66) surveys over the course of the 2015 public input process period with eighteen (17) potential recommendations.

The following lists are all of the properties identified by the public for 2015 that were brought to the attention of the Commission):

Alekoko Fish Pond (Līhu'e District)

- Alexander Dam access (Kōloa District)
- 'Aliomanu Beach (Hanalei District)
- Coastal Lands from Lāwa'i to Waimea (Kōloa and Waimea District)
- Evslin Property (Waimea District)
- Hanapēpē River (Waimea District)
- Kalepa Mountain Trail access (Līhu'e District)
- Kaneiolouma Nukumoi Addition (Kōloa District)
- Manawaiopuna Falls (Līhu'e District)
- Nāwiliwili Stream (Līhu'e District)
- Pāpa'a Beach Access (Kawaihau District)
- Rice Street Nāwiliwili Stretch Road (Līhu'e District)
- Salt Pond Beach Park Reserve (Waimea District)
- Shoreline Port Allen to Hanapepe River (Waimea District)
- Traditional access from Port Allen to McBryde Camp One (Waimea District)
- Wahiawa Gulch (Waimea District)
- Wailua River Park (Līhu'e District)

# Appendix A

**Charter Amendment** 

#### OFFICE OF THE COUNTY CLERK

2002 AMENDMENT
The Charter of the County of Kauai

### "Section 19.15. Fund Administration.

- A. Deposit of Funds. Money received by officers and employees shall be deposited promptly to the county's account in depositories authorized by law.
- B. Creation of Funds. In addition to the funds established by this charter, the mayor, with the approval of the council, may establish other funds when necessary and when no appropriate class of funds exists. Nothing in this section shall preclude the council from introducing and adopting other funds by ordinance.
  - C. Public Access, Open Space. Natural Resources Preservation Fund.
  - (1) In adopting each fiscal year's budget and capital program, the council shall appropriate a minimum of one-half of one percent of the certified real property tax revenues to a fund known as the public access, open space, natural resources preservation fund. The moneys in this fund shall be utilized for purchasing or otherwise acquiring lands or property entitlements for land conservation purposes in the county of Kauai for the following purposes: public outdoor recreation and education, including access to beaches and mountains; preservation of historic or culturally important land areas and sites; protection of significant habitats or ecosystems, including buffer zones; preserving forests, beaches, coastal areas and agricultural lands; protecting watershed lands to preserve water quality and water supply; conserving land in order to reduce erosion, floods, landslides, and runoff; improving disabled and public access to, and enjoyment of, public land, and open space; acquiring disabled and public access to public land, and open space.
  - (2) The moneys in this fund may also be used for the payment of interest, principal, and premium, if any, due with respect to bonds issued pursuant to Sections 3.13, 3.14, or 3.15, Charter, in whole or in part for the purposes enumerated in paragraph (1) of this section and for the payment of costs associated with the purchase, redemption or refunding of such bonds.
  - (3) At any given time, no more than five percent (5%) of this fund shall be used for administrative expenses
  - (4) Any balance remaining in this fund at the end of any fiscal year shall not lapse, but shall remain in the fund, accumulating from year to year. The moneys in this fund shall not be used for any purpose except those listed in this section.
  - (5) The Council shall by ordinance establish procedures for the administration and priorities for the expenditure of moneys in this fund."

"Section 19.08. Administration and Enforcement of the Annual Budget Ordinance.

- A. The enactment of the annual budget ordinance shall constitute an appropriation of the sums specified therein for the purposes and from the funds indicated. Such appropriation shall be considered valid only for the fiscal year for which made, and any part of such appropriation which is not encumbered or expended shall lapse at the end of the fiscal year, except that appropriations to the fund established by paragraph C of section 19.15 shall not lapse, but shall remain in the fund, accumulating from year-to-year. Agencies authorized to make expenditures under the annual budget ordinance may proceed without other authority from the council to incur obligations or make expenditures for proper purposes to the extent that the moneys are available and as allotted.
- B. Immediately following the enactment of the annual budget ordinance, the heads of all agencies shall submit to the director of finance schedules showing the expenditures anticipated for each quarter of the fiscal year.
- C. The approval of an expenditure schedule by the mayor shall constitute a budgetary allotment which shall, unless a revision thereof is approved by the mayor, be binding upon such agencies and the director of finance shall approve or issue no requisition, purchase order, voucher or warrant that is not in accordance with such allotment.
- D. The allotment herein provided may be altered at any time by the mayor. The mayor shall direct appropriate revisions in allotments to keep expenditures within the revenues received or anticipated.
- E. Any part of an allotment which is not expended or encumbered shall be deemed re-allotted for the next allotment period.
- F. The mayor may at any time transfer an unencumbered appropriation balance or portion thereof within a division or between divisions in the same department. Transfers between departments, boards or commissions shall be made only by the council by ordinance adopted pursuant to Section 19.07B, upon the recommendations of the mayor."
- "Section 19.12. Lapse of Appropriations. Every appropriation shall lapse at the close of the fiscal year to the extent that it has not been expended or encumbered, except appropriations to the fund established by paragraph C of section 19.15 and appropriations for capital budget items where any portion of said appropriation has been expended."

These Amendments to Sections 19.15, 19.08, and 19.12 of The Charter of the County of Kauai were duly adopted by the voters at the November 2002 General Election.

Lihue, Hawaii November 26, 2002

Peter A. Nakamura

County Clerk, County of Kauai

Appendix B

Ordinance 812

# A BILL FOR AN ORDINANCE TO ADMINISTER THE PUBLIC ACCESS, OPEN SPACE, NATURAL RESOURCES PRESERVATION FUND

BE IT ORDAINED BY THE COUNCIL OF THE COUNTY OF KAUA'I, STATE OF HAWAI'I:

SECTION 1. A new Article 14, entitled "Public Access, Open Space and Natural Resources Preservation Fund" is hereby added to Title III, Chapter 6, of the Kaua'i County Code 1987, as amended, to read as follows:

#### "TITLE III.

#### TAXATION AND FINANCIAL ADMINISTRATION

#### **CHAPTER**

### GENERAL PROVISIONS RELATING TO FINANCE

(The purpose of this Chapter is to accommodate those non-tax ordinances that deal with the subject of county fiscal administration.)

Article 14	Public Access, Open Space, and Natural Resources Preservation Fund.
Sec. 6-14.1	Purpose.
Sec. 6-14.2	Administration.
Sec. 6-14.3	Appropriation of Funds.

# ARTICLE 14. PUBLIC ACCESS, OPEN SPACE AND NATURAL RESOURCES PRESERVATION FUND

#### Sec. 6-14.1 Purpose.

- (a) In adopting each fiscal year's budget and capital program, the Council shall appropriate a minimum of one-half of one percent (0.5%) of the certified real property tax revenues to a fund known as the Public Access, Open Space, and Natural Resources Preservation Fund ("Fund"). The moneys in this Fund shall be utilized for purchasing or otherwise acquiring lands or property entitlements for land conservation purposes in the County of Kaua'i for the following purposes:
  - (1) Public outdoor recreation and education, including access to beaches and mountains;
    - (2) Preservation of historic or culturally important land areas and sites;
  - (3) Protection of significant habitats or ecosystems, including buffer zones;
    - (4) Preserving forests, beaches, coastal areas and agricultural lands;
  - (5) Protecting watershed lands to preserve water quality and water supply;
  - (6) Conserving land in order to reduce erosion, floods, landslides, and runoff;
  - (7) Improving disabled and public access to, and enjoyment of, public land and open space;
  - (8) Acquiring disabled and public access to public land, and open space.
- (b) The moneys in this Fund may also be used for the payment of interest, principal, and premium, if any, due with respect to bonds issued pursuant to Sections 3.13, 3.14, or 3.15, Charter, in whole or in part for the purposes enumerated

in paragraph (a) of this section and for the payment of costs associated with the purchase, redemption or refunding of such bonds.

(c) Any balance remaining in this Fund at the end of any fiscal year shall not lapse, but shall remain in the fund, accumulating from year to year. The moneys in this Fund shall not be used for any purpose except those listed in this section.

#### "Sec. 6-14.2 Administration.

(a) A community-based process that incorporates countywide community input for the purposes of establishing annual recommended priorities of lands or other property entitlements to be acquired for those land conservation purposes described in Section 6-14.1(a) of this article and paragraph C of Section 19.15 of the Charter shall be utilized by the County.

To meet this intent, a fund advisory commission ('Commission') shall be established consisting of [seven (7)] nine (9) appointees. [The Mayor shall appoint three (3) members, the Council shall appoint three (3) members, and the seventh member shall be appointed by the appointed six (6). If there is no agreement on the selection of the seventh member within forty-five (45) days of the appointment of the sixth member, the seventh member shall be appointed by the Mayor and confirmed by the Council. The appointing authorities shall consider representation from each of the following six (6) development plan areas when making appointments to the Commission:

- (1) Waimea Kekaha;
- (2) Hanapēpē 'Ele'ele;
- (3) Kōloa Poʻipū Kalāheo
- (4) Līhu'e Hanamā'ulu;
- (5) Kapa'a Wailua; and
- (6) North Shore (Anahola to Hā'ena)]
- (1) The Mayor shall select four (4) appointees, with at least one (1) from each of the following development plan areas and one (1) at-large:
  - (A) Waimea Kekaha;
  - (B) Līhu'e Hanamā'ulu; and
  - (C) Kapa'a Wailua.
- (2) The Council shall select four (4) appointees, with at least one (1) from each of the following development plan areas and one (1) at-large:
  - (A) Hanapēpē 'Ele'ele,
  - (B) Köloa Po'ipū Kalāheo; and
  - (C) North Shore (Anahola to Hā'ena)
- (3) One (1) island wide, at-large appointee shall be selected by the appointed eight (8). If there is no agreement on the selection of the one (1) additional member within forty-five (45) days of the appointment of the eight member, the one (1) additional member shall be appointed by the Mayor and confirmed by the Council.
  - (4) <u>Initial terms of appointment shall be as follows:</u>
  - (A) All at-large appointees shall serve initial terms of one (1) year.
  - (B) Two (2) Mayoral district appointees shall serve three-year terms.
  - (C) One (1) Mayoral district appointee shall serve an initial one-year term.
  - (D) Two Council district appointees shall serve initial terms of two (2) years.
  - (E) One Council district appointee shall serve a three-year term.

Pursuant to Charter Section 23.02(B), all subsequent appointments shall serve for staggered terms of three (3) years and until their successors are appointed. However, no holdover term shall extend beyond ninety (90) days.

#### (5) The role of the Commission shall be to:

- (A) Work with the Planning Department to develop an annual list of priority projects to be considered for funding; and
- (B) Solicit public input on development of the annual list of priority projects to be considered for funding.
- (b) The Commission shall establish annual recommended priorities of lands or property entitlements to be acquired, or for the funding of projects directly related to the purposes of this article.
- (c) For administrative purposes, this Commission shall be attached to the Planning Department.
- (d) At any given time, no more than five percent (5%) of this fund shall be used for administrative expenses.
- (e) Meetings of this Commission shall comply with requirements of Chapter 92, Hawai'i Revised Statutes (the 'Sunshine Law').
- (f) The Commission shall adopt administrative rules of procedure pursuant to Chapter 91, Hawai'i Revised Statutes (the 'Hawai'i Administrative Procedures Act') within one hundred and eighty (180) days of the full appointment of the Commission's membership.

### Sec. 6-14.3 Appropriation of Funds.

- (a) Appropriations for expenditure from this fund shall be made by ordinance.
- (b) The Commission shall transmit annual recommendations to the Council for priorities of lands or other property entitlements to be acquired, or for the funding of projects directly related to the purposes of this article."
- SECTION 2. <u>Severability</u>. If any provision of this ordinance, or the application thereof to any person or property or circumstances is held invalid, the invalidity does not affect other provisions or applications of the ordinance which can be given effect without the invalid provision or application, and to this end the provisions of this ordinance are severable.

SECTION 3. Effective Date. This ordinance shall take effect upon its enactment.

INTRODUCED BY: /s/ BILL "KAIPO" ASING

DATE OF INTRODUCTION:

July 17, 2003
Līhu'e, Kaua'i, Hawai'i
D:\My Documents\BILLS\2078 d1.doc/JFT:ao

### CERTIFICATE OF THE COUNTY CLERK

I hereby certify that heretofore attached is a true and correct copy of Bill No. 2078, Draft 1, which was adopted on second and final reading by the Council of the County of Kauai at its meeting held on December 8, 2003, by the following vote:

FOR ADOPTION: Furfaro, Munechika, Rapozo, Tokioka,

Yukimura, Asing

TOTAL - 6,

AGAINST ADOPTION: None

TOTAL - 0,

EXCUSED & NOT VOTING: Kaneshiro

TOTAL - 1.

Lihue, Hawaii December 9, 2003

Peter A. Nakamura

County Clerk, County of Kauai

ATTEST:

Chairman & Presiding Office

DATE OF TRANSMITTAL TO MAYOR:

December 9, 2003

Approved this \_\_15<sup>th</sup> day of

Dacember, 2003.

County of Kauai

Appendix C

Ordinance 925

A BILL FOR AN ORDINANCE AMENDING CHAPTER 6, ARTICLE 14, KAUA'I COUNTY CODE 1987, AS AMENDED, RELATING TO THE PUBLIC ACCESS, OPEN SPACE, AND NATURAL RESOURCES PRESERVATION FUND

BE IT ORDAINED BY THE COUNCIL OF THE COUNTY OF KAUA'I, STATE OF HAWAI'I:

SECTION 1. Findings and purpose. The Council of the County of Kaua'i finds that to better manage the Public Access and Open Space on Kaua'i, the Council should expand the scope of duties of this Commission.

The Council finds that it needs to improve the Commission's operational efficiencies and bring the scope of the Commission's duties in alignment with the expectations and needs of the people of the County of Kaua'i.

SECTION 2. Chapter 6, Article 14 of the Kaua'i County Code 1987, as amended, is hereby amended to read as follows:

### "Sec. 6-14.1 Purpose.

- (a) In adopting each fiscal year's budget and capital program, the Council shall appropriate a minimum of one-half of one percent (0.5%) of the certified real property tax revenues to a fund known as the Public Access, Open Space, and Natural Resources Preservation Fund ("Fund"). The moneys in this Fund shall be utilized for purchasing or otherwise acquiring lands or property entitlements for land conservation purposes in the County of Kaua'i for the following purposes:
  - (1) Public outdoor recreation and education, including access to beaches and mountains;
  - (2) Preservation of historic or culturally important land areas and sites;
  - (3) Protection of significant habitats or ecosystems, including buffer zones;
  - (4) Preserving forests, beaches, coastal areas and agricultural lands;
  - (5) Protecting watershed lands to preserve water quality and water supply;
  - (6) Conserving land in order to reduce erosion, floods, landslides, and runoff;

- (7) Improving [disabled and] public access to, and enjoyment of, public land and open space;
- (8) Acquiring [disabled and] public access to public land, and open space.
  - (9) Conserving land for open space and scenic values.
- (b) The moneys in this Fund may also be used for the payment of interest, principal, and premium, if any, due with respect to bonds issued pursuant to Sections 3.13, 3.14, or 3.15, Charter, in whole or in part for the purposes enumerated in paragraph (a) of this section and for the payment of costs associated with the purchase, redemption or refunding of such bonds.
- (c) Any balance remaining in this Fund at the end of any fiscal year shall not lapse, but shall remain in the fund, accumulating from year to year. The moneys in this Fund shall not be used for any purpose except those listed in this section.

#### Sec. 6-14.2 Administration.

(a) A community-based process that incorporates countywide community input for the purposes of establishing [annual] <u>biennial</u> recommended priorities of lands or other property entitlements to be acquired for those land conservation purposes described in Section 6-14.1(a) of this article and paragraph C of Section 19.15 of the Charter shall be utilized by the County.

To meet this intent, a fund advisory commission ("Commission") shall be established consisting of nine (9) appointees.

- (1) The Mayor shall select four (4) appointees, with at least one (1) from each of the following development plan areas and one (1) at-large:
  - (A) Waimea Kekaha;
  - (B) Līhu'e Hanamā'ulu; and
  - (C) Kapa'a Wailua.
- (2) The Council shall select four (4) appointees, with at least one (1) from each of the following development plan areas and one (1) at-large:
  - (A) Hanapēpē 'Ele'ele,
  - (B) Kōloa Poʻipū Kalāheo; and
  - (C) North Shore (Anahola to Hā'ena)

- (3) One (1) island wide, at-large appointee shall be selected by the [appointed eight (8)] seated members. If there is no agreement on the selection of the one (1) additional member within [forty-five (45)] seventy-five (75) days of the [appointment of the eight member] vacancy, [the one (1) additional member shall be appointed by] the power to fill that vacancy shall fall to the Mayor and confirmed by the Council.
  - [(4) Initial terms of appointment shall be as follows:
  - (A) All at-large appointees shall serve initial terms of one (1) year.
  - (B) Two (2) Mayoral district appointees shall serve three-year terms.
  - (C) One (1) Mayoral district appointee shall serve an initial one-year term.
  - (D) Two Council district appointees shall serve initial terms of two (2) years.
  - (E) One Council district appointee shall serve a three-year term.]
- (4) Pursuant to Charter Section 23.02(B), all subsequent appointments shall serve for staggered terms of three (3) years and until their successors are appointed. However, no holdover term shall extend beyond ninety (90) days.
  - (5) The role of the Commission shall be to:
  - (A) Work with the Planning Department to develop a [annual] biennial list of priority projects to be considered for funding; and
  - (B) Solicit public input on development of the [annual] biennial list of priority projects to be considered for funding.
  - (C) Prepare an annual report for the Mayor and Council's review. This report should include, but not be limited to, a list of:
    - (i) Accomplishments;
    - (ii) Challenges;
    - (iii) Future goals and objectives; and
    - (iv) Recommendations.
  - (6) The Commission is also authorized to:
  - (A) Advocate and be a resource for public access, open space, and natural resources preservation planning for the County of Kaua'i;

- (B) Provide feedback on Department's implementation of priority recommendations:
- (C) Serve as a forum to receive public input on issues relating to the nine land conservation purposes outlined in Section 6-14.1 (a) (1) through (9);
- (D) Assist with the resolution of issues relating to the nine land conservation purposes outlined in Section 6-14.1 (a) (1) through (9); and
- (E) Biennially report the balance and review the sufficiency of the Public Access, Open Space and Natural Resources Preservation Fund to the Council and the Administration.
- (b) The Commission shall establish [annual] <u>biennial</u> recommended priorities of lands or property entitlements to be acquired, or for the funding of projects directly related to the purposes of this article.
- (c) For administrative purposes, this Commission shall be attached to the Planning Department.
- (d) At any given time, no more than five percent (5%) of this fund shall be used for administrative expenses.
- (e) Meetings of this Commission shall comply with requirements of Chapter 92, Hawai'i Revised Statutes (the "Sunshine Law").
- (f) The Commission shall adopt administrative rules of procedure pursuant to Chapter 91, Hawai'i Revised Statutes (the "Hawai'i Administrative Procedures Act") within one hundred and eighty (180) days of the full appointment of the Commission's membership.

### Sec. 6-14.3 Appropriation of Funds.

- (a) Appropriations for expenditure from this fund shall be made by ordinance.
- (b) The Commission shall transmit [annual] <u>biennial</u> recommendations to the Council for priorities of lands or other property entitlements to be acquired, or for the funding of projects directly related to the purposes of this article.
- (c) Funds may be appropriated to another government entity, private owner, or nonprofit organization and used to acquire an interest in property with the requirement that lands or entitlements benefit the public and are protected in perpetuity.
- (d) Lands or other property entitlements to be acquired may be owned or held by the County of Kaua'i, other government entity, or nonprofit organization with the requirement that lands or entitlements benefit the public and are protected in perpetuity.
- (e) Lands or other property entitlements to be acquired may be managed by the County of Kaua`i, other government entity, private owner, or nonprofit organization with the requirement that lands or entitlements benefit the public and are protected in perpetuity."

SECTION 3. If any provision of this ordinance or application thereof to any person, persons, or circumstances is held invalid, the invalidity does not affect the other provisions or applications of this ordinance which can be given effect without the invalid provision or application, and to this end, the provisions of this ordinance are severable.

SECTION 4. Ordinance material to be repealed is bracketed. New ordinance material is underscored. When revising, compiling or printing this ordinance for inclusion in the Kaua'i County Code, 1987, as amended, the brackets, bracketed material, and underscoring shall not be included.

SECTION 5. This ordinance shall take effect upon approval.

### INTRODUCED BY:

/s/ NADINE K. NAKAMURA
(By Request)

### DATE OF INTRODUCTION:

December 1, 2011

Līhu'e, Kaua'i, Hawai'i
(V:\CS OFFICE FILES\BILLS\2010-2012 term\Public Access Open Space Natural Resources Preservation Fund Bill 2423, D1(SS)\_ds.doc)

### CERTIFICATE OF THE COUNTY CLERK

I hereby certify that heretofore attached is a true and correct copy of Bill No. 2423, Draft 1, which was adopted on second and final reading by the Council of the County of Kaua'i at its meeting held on March 28, 2012 and continued on March 29, 2012 by the following vote:

FOR ADOPTION: Bynum, Chang, Kuali'i, Nakamura, Rapozo

Yukimura, Furfaro

TOTAL -7,

AGAINST ADOPTION: None

Iona

EXCUSED & NOT VOTING: None RECUSED & NOT VOTING: None

TOTAL - 0, TOTAL - 0.

Līhu'e, Hawai'i March 30, 2012

Ricky Watanabe

County Clerk, County of Kaua'i

ATTEST:

Jay Furfarq

Chairman & Presiding Officer

DATE OF TRANSMITTAL TO MAYOR:

April 3, 2012

Approved this 5thday of

April , 2012.

Bernard P. C<del>arvalho Jr</del>.

Mayor

County of Kaua'i

Appendix D

**Ordinance 936** 

A BILL FOR AN ORDINANCE AMENDING CHAPTER 6, ARTICLE 14, KAUA'I COUNTY CODE 1987, AS AMENDED, RELATING TO THE PUBLIC ACCESS, OPEN SPACE, AND NATURAL RESOURCES PRESERVATION FUND

BE IT ORDAINED BY THE COUNCIL OF THE COUNTY OF KAUA'I, STATE OF HAWAI'I:

SECTION 1. Findings and purpose. The Council of the County of Kaua'i finds that areas of Public Access and Open Space are of immense importance to the community of Kaua'i.

The Council finds that, in order to provide the community of Kaua'i with adequate areas of Public Access and Open Space, the annual allocation made to the Public Access, Open Space, and Natural Resources Preservation Fund should be increased from a minimum of one-half of one percent (0.5%) to one and one-half of one percent (1.5%) of the County's certified real property tax revenue.

SECTION 2. Chapter 6, Article 14 of the Kaua'i County Code 1987, as amended, is hereby amended to read as follows:

### "Sec. 6-14.1 Purpose.

- (a) In adopting each fiscal year's budget and capital program, the Council shall appropriate a minimum of [one-half of one percent (0.5%)] one and one-half of one percent (1.5%) of the certified real property tax revenues to a fund known as the Public Access, Open Space, and Natural Resources Preservation Fund ("Fund"). The moneys in this Fund shall be utilized for purchasing or otherwise acquiring lands or property entitlements for land conservation purposes in the County of Kaua'i for the following purposes:
  - (1) Public outdoor recreation and education, including access to beaches and mountains;
  - (2) Preservation of historic or culturally important land areas and sites;
  - (3) Protection of significant habitats or ecosystems, including buffer zones;
  - (4) Preserving forests, beaches, coastal areas and agricultural lands:
  - (5) Protecting watershed lands to preserve water quality and water supply;

- (6) Conserving land in order to reduce erosion, floods, landslides, and runoff;
- (7) Improving public access to, and enjoyment of, public land and open space;
  - (8) Acquiring public access to public land, and open space.
  - (9) Conserving land for open space and scenic values.
- (b) The moneys in this Fund may also be used for the payment of interest, principal, and premium, if any, due with respect to bonds issued pursuant to Sections 3.13, 3.14, or 3.15, Charter, in whole or in part for the purposes enumerated in paragraph (a) of this section and for the payment of costs associated with the purchase, redemption or refunding of such bonds.
- (c) Any balance remaining in this Fund at the end of any fiscal year shall not lapse, but shall remain in the fund, accumulating from year to year. The moneys in this Fund shall not be used for any purpose except those listed in this section.

### Sec. 6-14.2 Administration.

(a) A community-based process that incorporates countywide community input for the purposes of establishing biennial recommended priorities of lands or other property entitlements to be acquired for those land conservation purposes described in Section 6-14.1(a) of this article and paragraph C of Section 19.15 of the Charter shall be utilized by the County.

To meet this intent, a fund advisory commission ("Commission") shall be established consisting of nine (9) appointees.

- (1) The Mayor shall select four (4) appointees, with at least one (1) from each of the following development plan areas and one (1) at-large:
  - (A) Waimea Kekaha;
  - (B) Līhu'e Hanamā'ulu; and
  - (C) Kapa'a Wailua.
- (2) The Council shall select four (4) appointees, with at least one (1) from each of the following development plan areas and one (1) at-large:
  - (A) Hanapēpē 'Ele'ele,
  - (B) Kōloa Poʻipū Kalāheo; and
  - (C) North Shore (Anahola to Hā'ena)

- (3) One (1) island wide, at-large appointee shall be selected by the seated members. If there is no agreement on the selection of the one (1) additional member within seventy-five (75) days of the vacancy, the power to fill that vacancy shall fall to the Mayor and confirmed by the Council.
- (4) Pursuant to Charter Section 23.02(B), all subsequent appointments shall serve for staggered terms of three (3) years and until their successors are appointed. However, no holdover term shall extend beyond ninety (90) days.

### (5) The role of the Commission shall be to:

- (A) Work with the Planning Department to develop a biennial list of priority projects to be considered for funding; and
- (B) Solicit public input on development of the biennial list of priority projects to be considered for funding.
- (C) Prepare an annual report for the Mayor's and Council's review. This report should include, but not be limited to, a list of:
  - (i) Accomplishments;
  - (ii) Challenges;
  - (iii) Future goals and objectives; and
  - (iv) Recommendations.

# (6) The Commission is also authorized to:

- (A) Advocate and be a resource for public access, open space, and natural resources preservation planning for the County of Kaua'i;
- (B) Provide feedback on Department's implementation of priority recommendations;
- (C) Serve as a forum to receive public input on issues relating to the nine land conservation purposes outlined in Section 6-14.1 (a) (1) through (9);
- (D) Assist with the resolution of issues relating to the nine land conservation purposes outlined in Section 6-14.1 (a) (1) through (9); and
- (E) Biennially report the balance and review the sufficiency of the Public Access, Open Space and Natural Resources Preservation Fund to the Council and the Administration.
- (b) The Commission shall establish biennial recommended priorities of lands or property entitlements to be acquired, or for the funding of projects directly related to the purposes of this article.

- (c) For administrative purposes, this Commission shall be attached to the Planning Department.
- (d) At any given time, no more than five percent (5%) of this fund shall be used for administrative expenses.
- (e) Meetings of this Commission shall comply with requirements of Chapter 92, Hawai'i Revised Statutes (the "Sunshine Law").
- (f) The Commission shall adopt administrative rules of procedure pursuant to Chapter 91, Hawai'i Revised Statutes (the "Hawai'i Administrative Procedures Act") within one hundred and eighty (180) days of the full appointment of the Commission's membership.

### Sec. 6-14.3 Appropriation of Funds.

- (a) Appropriations for expenditure from this fund shall be made by ordinance.
- (b) The Commission shall transmit biennial recommendations to the Council for priorities of lands or other property entitlements to be acquired, or for the funding of projects directly related to the purposes of this article.
- (c) Funds may be appropriated to another government entity, private owner, or nonprofit organization and used to acquire an interest in property with the requirement that lands or entitlements benefit the public and are protected in perpetuity.
- (d) Lands or other property entitlements to be acquired may be owned or held by the County of Kaua`i, other government entity, or nonprofit organization with the requirement that lands or entitlements benefit the public and are protected in perpetuity.
- (e) Lands or other property entitlements to be acquired may be managed by the County of Kaua`i, other government entity, private owner, or nonprofit organization with the requirement that lands or entitlements benefit the public and are protected in perpetuity."
- SECTION 3. If any provision of this ordinance or application thereof to any person, persons, or circumstances is held invalid, the invalidity does not affect the other provisions or applications of this ordinance which can be given effect without the invalid provision or application, and to this end, the provisions of this ordinance are severable.
- SECTION 4. Ordinance material to be repealed is bracketed. New ordinance material is underscored. When revising, compiling or printing this ordinance for inclusion in the Kaua'i County Code, 1987, as amended, the brackets, bracketed material, and underscoring shall not be included.

### SECTION 5.

This ordinance shall take effect on July 1, 2013.

INTRODUCED BY:

OANN A. YUKIMURA

TIM BYNU<del>M</del>

## DATE OF INTRODUCTION:

October 10, 2012

Līhu'e, Kaua'i, Hawai'i V\Bills\Open Space preservation fund/2010-2012 term\JY-TB/GG\_lc

### CERTIFICATE OF THE COUNTY CLERK

I hereby certify that heretofore attached is a true and correct copy of Bill No. 2453, which was adopted on second and final reading by the Council of the County of Kauai at its meeting held on November 28, 2012, by the following vote:

FOR ADOPTION: Bynum, Chang, Kuali'i, Nakamura, Rapozo

TOTAL - 7,

Yukimura, Furfaro

AGAINST ADOPTION: None

TOTAL - 0

EXCUSED & NOT VOTING: None

TOTAL - 0.

Līhu'e, Hawai'i November 30, 2012

Ricky Watanabe

County Clerk, County of Kaua'i

ATTEST:

Jay Furfaro

Chairman & Presiding Officer

### DATE OF TRANSMITTAL TO MAYOR:

November 30, 2012

Approved this 14th day of

December

2012.

Bernard P. Carvalho Jr.

Mayor

County of Kaua'i

Appendix E

**Ordinance 986** 

### A BILL FOR AN ORDINANCE AMENDING CHAPTER 6, ARTICLE 14, KAUA'I COUNTY CODE 1987, AS AMENDED, RELATING TO THE PUBLIC ACCESS, OPEN SPACE, NATURAL RESOURCES PRESERVATION FUND

BE IT ORDAINED BY THE COUNCIL OF THE COUNTY OF KAUA'I, STATE OF HAWAI'I:

SECTION 1. Findings and purpose. The Council of the County of Kaua'i finds that areas of Public Access and Open Space are of immense importance to the community of Kaua'i County. The Council of Kaua'i also finds that fiscal responsibility and appropriate budget practices are essential for an efficient government.

The Council finds that, in order to balance its duty to provide the community of Kaua'i County with adequate areas of Public Access and Open Space and to practice fiscally responsible management, the annual allocation made to the Public Access, Open Space, Natural Resources Preservation Fund should be set at a minimum of one-half of one percent (0.5%) of the County's certified real property tax revenue.

- SECTION 2. Chapter 6, Article 14 of the Kaua'i County Code 1987, as amended is hereby amended by amending its title to read as follows:
- "Article 14. Public Access, Open Space, [and] Natural Resources Preservation Fund"
- SECTION 3. Section 6-14.1 of the Kaua'i County Code 1987, as amended is hereby amended by amending subsection (a) to read as follows:
  - "(a) In adopting each fiscal year's budget and capital program, the Council shall appropriate a minimum of [one and one-half percent (1.5%)] one-half of one percent (0.5%) of the certified real property tax revenues to a fund known as the public access, open space, [and] natural resources preservation fund ("fund"). The moneys in this fund shall be utilized for purchasing or otherwise acquiring lands or property entitlements for land conservation purposes in the County of Kaua'i for the following purposes:
    - (1) Public outdoor recreation and education, including access to beaches and mountains;
    - (2) Preservation of historic or culturally important land areas and sites:
    - (3) Protection of significant habitats or ecosystems, including buffer zones;
    - (4) Preserving forests, beaches, coastal areas and agricultural lands:
    - (5) Protecting watershed lands to preserve water quality and water supply;

- (6) Conserving land in order to reduce erosion, floods, landslides, and runoff;
- (7) Improving public access to, and enjoyment of, public land, and open space;
  - (8) Acquiring public access to public land, and open space[.];
  - (9) Conserving land for open space and scenic values."
- SECTION 4. Section 6-14.2 of the Kaua'i County Code 1987, as amended is hereby amended by amending subsection (a)(6) to read as follows:
  - "(6) The Commission is also authorized to:
  - (A) Advocate and be a resource for public access, open space, and natural resources preservation planning for the County of Kaua'i;
  - (B) Provide feedback on the Department's implementation of priority recommendations;
  - (C) Serve as a forum to receive public input on issues relating to the nine (9) land conservation purposes outlined in Sec. 6-14.1(a)(1) through (9);
  - (D) Assist with the resolution of issues relating to the nine (9) land conservation purposes outlined in Sec. 6-14.1(a)(1) through (9); and
  - (E) Biennially report the balance and review the sufficiency of the public access, open space, [and] natural resources preservation fund to the Council and the Administration."
- SECTION 5. If any provision of this Ordinance or the application thereof to any person or circumstance is held invalid, the invalidity does not affect other provisions or applications of the Ordinance which can be given effect without the invalid provision or application, and to this end the provisions of this Ordinance are severable.
- SECTION 6. Material to be deleted is bracketed. New material is underscored. When revising, compiling, or printing this Ordinance, the brackets, bracketed material, and underscoring need not be included.

SECTION 7. This Ordinance shall take effect upon its approval.

Introduced by:

MASON K. CHOCK (By Request)

### DATE OF INTRODUCTION:

March 25, 2015

Līhu'e, Kaua'i, Hawai'i V:\BILLS\2014-2016 TERM\Bill Amend Open Space Fund 2015 JA:aa

### CERTIFICATE OF THE COUNTY CLERK

I hereby certify that heretofore attached is a true and correct copy of Bill No. 2585, which was passed on first reading and ordered to print by the Council of the County of Kaua'i at its meeting held on March 25, 2015, by the following vote:

FOR PASSAGE:	Chock, Hooser, Kagawa, Kaneshiro,	
	Kualiʻi, Yukimura, Rapozo	TOTAL - 7*
AGAINST PASSAGE:	None	TOTAL - 0,
EXCUSED & NOT VOTING:	None	TOTAL - 0,
RECUSED & NOT VOTING:	None	TOTAL - 0.

\*Pursuant to Rule No. 5(b) of the Rules of the Council of the County of Kaua'i, Councilmember Hooser and Councilmember Yukimura were noted as voting silent, but shall be recorded as an affirmative for the motion.

Līhu'e, Hawai'i March 27, 2015

Jade K. Fountain-Tanigawa

Deputy County Clerk, County of Kaua'i

### CERTIFICATE OF THE COUNTY CLERK

I hereby certify that heretofore attached is a true and correct copy of Bill No. 2585, which was adopted on second and final reading by the Council of the County of Kaua'i at its meeting held on May 6, 2015, by the following vote:

None

None

FOR ADOPTION:

AGAINST ADOPTION:

EXCUSED & NOT VOTING:

**RECUSED & NOT VOTING:** 

Līhu'e, Hawai'i May 7, 2015 Kagawa, Kaneshiro, Kuali'i, Rapozo

Chock, Hooser, Yukimura

TOTAL - 3,

TOTAL - 0,

TOTAL - 4.

TOTAL - 0.

Jade K. Fountain-Tanigawa County Clerk, County of Kaua'i

ATTEST:

Mel Rapozo

Chairman & Presiding Officer

DATE OF TRANSMITTAL TO MAYOR:

May 7, 2015

Approved this 13thday of

May

, 2015.

Bernard P. Carvalho, Jr.

 ${\bf Mayor}$ 

County of Kauaʻi

# Appendix F

**Abstracts for each Acquisition Recommendation** 

### Access to Kukui'ula Bay through the former Hoban property (Kōloa District)



Owner	TMK	Address	Acres	Assessment
2001 Leight Family Trust	(4)2-6-003:017	4432 Lāwa'i Beach Rd	0.2842	\$3,535,400

- Purchase of pedestrian easement from Lāwa'i Beach Road to shoreline along southwest property line.
- Existing County of Kaua'i drainage easement at this location was traditionally used by local residents to access the shoreline, but property owner now prohibits access.
- Additional funding for the creation of a pedestrian easement for beach access may be available through Conditions of Ordinance PM-2004-370 relating to Zoning Designation at Kukui'ula, Kaua'i, Section 2.15e(2), in consultation with the Kōloa Community Association.

<sup>\*</sup>Parcel boundaries appearing in aerial images are approximate.

# **Kauapea Beach Access**



Owner	TMK	Address	Acres	Assessment
KAPHA North Shore LLC	(4)5-2-004:071	Kauapea Road		

<sup>\*</sup>Parcel boundaries appearing in aerial images are approximate.

# Papaa Bay Beach Access (Kawaihau District)



Owner	TMK	Address	Acres	Assessment
Kaua'i Beach Properties LLC	(4)4-9-006:005			

### Recommendation:

• Purchase a vehicular easement through the parcel to the bay along the existing roadway corridor, including parking area easement at the makai end of the road.

<sup>\*</sup>Parcel boundaries appearing in aerial images are approximate.

# Salt Pond Beach Park Buffer Area for Protection of Hanapēpē Salt Pans (Waimea District)



Owners	TMK	Address	Acres	Assessment
State of Hawai'i(Gay & Robinson Inc, Lessee)	(4)1-8-008:020	Kaumuali'i Hwy	373.060	\$158,600
Robinson Family Partners	(4)1-8-008:021	Kaumuali'i Hwy	.900	\$207,200
State of Hawai'i(County of Kaua'i, Lessee)	(4)1-8-008:044	Off Lokokai Rd	1.906	\$0
			375.866	\$365,800

- Opportunity for the County to seek an executive order to transfer a portion of state lands to the County of Kaua'i for public recreational and cultural preservation purposes.
- Expansion Mauka and westward would allow reposition of uses in the area for improved protection and establishment of buffers for the significant salt pans.
- The Open Space Fund could fund the necessary subdivision process for the State-owned properties and the acquisition of the private property interests of a few of the properties in the beach park expansion area.

<sup>\*</sup>Parcel boundaries appearing in aerial images are approximate.

Kahoa o Kaneiolouma Preservation Area Expansion (originally listed as Kaneiolouma Heiau Complex Preservation Area Expansion (South) also known as Nukumoi [sic] Surf Shop Property (Kōloa District)

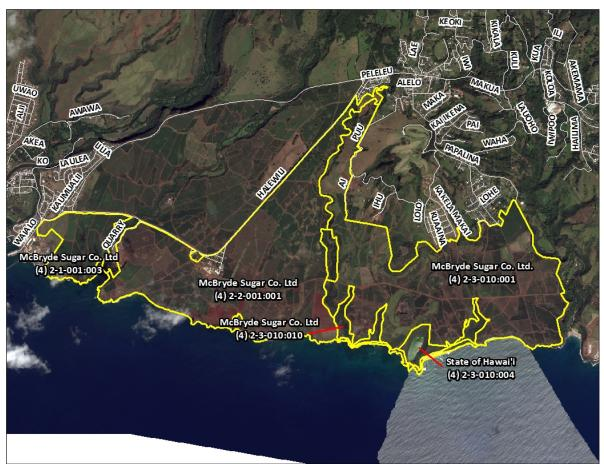


Owner	TMK	Address	Acres	Assessment
Kaha Kai Condominium	(4)2-8-017:016	2080 Hoone Rd	(1.202)	\$0
Kaha Kai LLC	(4)2-8-017:016;0001	Hoone Rd	.21	\$574,400
Kaha Kai LLC	(4)2-8-017:016;0002	Hoone Rd	.484	\$932,500
Kaha Kai LLC	(4)2-8-017:016;0003	Hoone Rd	.484	\$1,753,300
			1.202	\$3,260,200

- This parcel is adjacent to County owned land and is part of the culturally significant Kaneiolouma Heiau Complex of Poʻipū.
- The parcel's zoning is Open Special Treatment Cultural (ST-C) and Open Special Treatment Public (ST-P).
- Acquire the land lease or other encumbrances, or purchase the fee to expand efforts to restore, interpret and protect this important cultural place.

<sup>\*</sup>Parcel boundaries appearing in aerial images are approximate.

# Restoration and Expansion of Shoreline Access, Lāwa'i Kai to Port Allen (Kōloa District)



Owners	TMK	Address	Acres	Assessment
McBryde Sugar Co. Ltd.	(4)2-3-010:001	Niho Rd.	1504.928	\$1,727,500
State of Hawai'i McBryde Sugar Co. Ltd. (Lessee, Manuel	(4)2-3-010:004		18	\$0
Mederios)	(4)2-3-010:010		56.96	\$465,200
McBryde Sugar Co. Ltd.	(4)2-1-001:003	Halewili Rd.	233.499	\$13,783,800
			1813 387	\$15,976,500

- Public shoreline access along this coastline has become increasingly restricted by the land owner including the imposition of a no public entry period every year.
- Restore and expand shoreline accesses for fisherman and other coastal users from Halewili Road along a narrow coastal corridor stretching parallel along the shoreline.

<sup>\*</sup>Parcel boundaries appearing in aerial images are approximate.

### Kaluanono and Halulu Fishpond Access – Waipa (Hanalei District)



Owners	TMK	Address	Acres	Total Market Value
Waioli Corporation	(4)5-6-004:010	n/a	1.8	\$860,000
Waioli Corporation	(4)5-6-004:017	n/a	.25	\$1,104,000
			2.5	\$1,964,000

- Zoned Agriculture a 1.8 acre property, Kaluanono its historic name for this property along Waipa Stream that was traditionally planted in wetland kalo. Halulu Fishpond access is a .25 acre property which includes the community path to Halulu Fishpond and serves as an educational area during Waipa Foundation's Music and Mango Festival and Kalo Festival.
- Through partnership, community and non-profit organizations The Trust for Public Lands and Waipa Foundation purchasing of these two kuleana properties fortify's Waipa Foundations ability to achieve its goal of restoring an entire ahupua'a to this thriving place that feeds the community both physically and culturally.

<sup>\*</sup>Parcel boundaries appearing in aerial images are approximate.

### Wahi Pana at Kiahuna (Kōloa District)

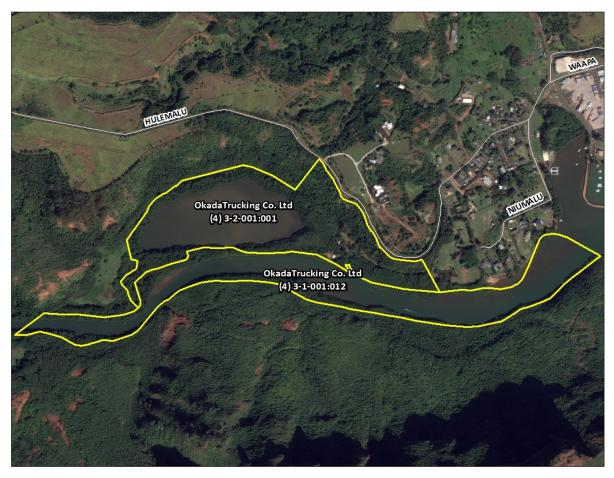


Owners	TMK	Address	Acres	Assessment
Paulele LLC	(4)2-8-031:199	Halalu Street	4.86	
			4.86	

- For purchase or conservation easement through partnerships with non-profit organizations to restore this archeological designated parcel. This parcel is a 4.86 acre and is one of 5 archeological sites in the Kiahuna area and the only one still overgrown with koa haole, cactus, and other invasive shrubs and grasses.
- This parcel is made up of a portion of the Kōloa Field system. The field system was a thriving agricultural enterprise for over 500 years.

<sup>\*</sup>Parcel boundaries appearing in aerial images are approximate.

# Alekoko (Menehune) Fishpond (Līhu'e District)



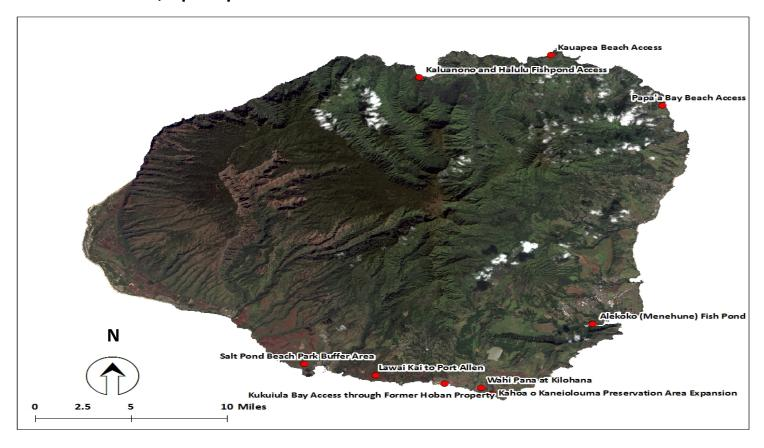
Owners	TMK	Address	Acres	Assessment
Okada Trucking Co Ltd	(4)3-2-001:001	n/a	55.408	\$888,500
Okada Trucking Co Ltd	(4)3-1-001:012	n/a	46.641	\$50,000
			102.049	\$938,500

- Acquisition of these parcels for protection and restoration of the fishpond and to prevent residential development on TMK (4)3-2-001:001, which may impact the historical integrity of this important cultural site.
- Restoration and preservation of the fishpond might best be accomplished through partnering with local non-profit organization Malama Huleia interested in the cultural, research, and educational potential of the site.

<sup>\*</sup>Parcel boundaries appearing in aerial images are approximate.

# Appendix G Island Map indicating Acquisition Recommendations

# Public Access, Open Space and Natural Resources Preservation Fund Commission



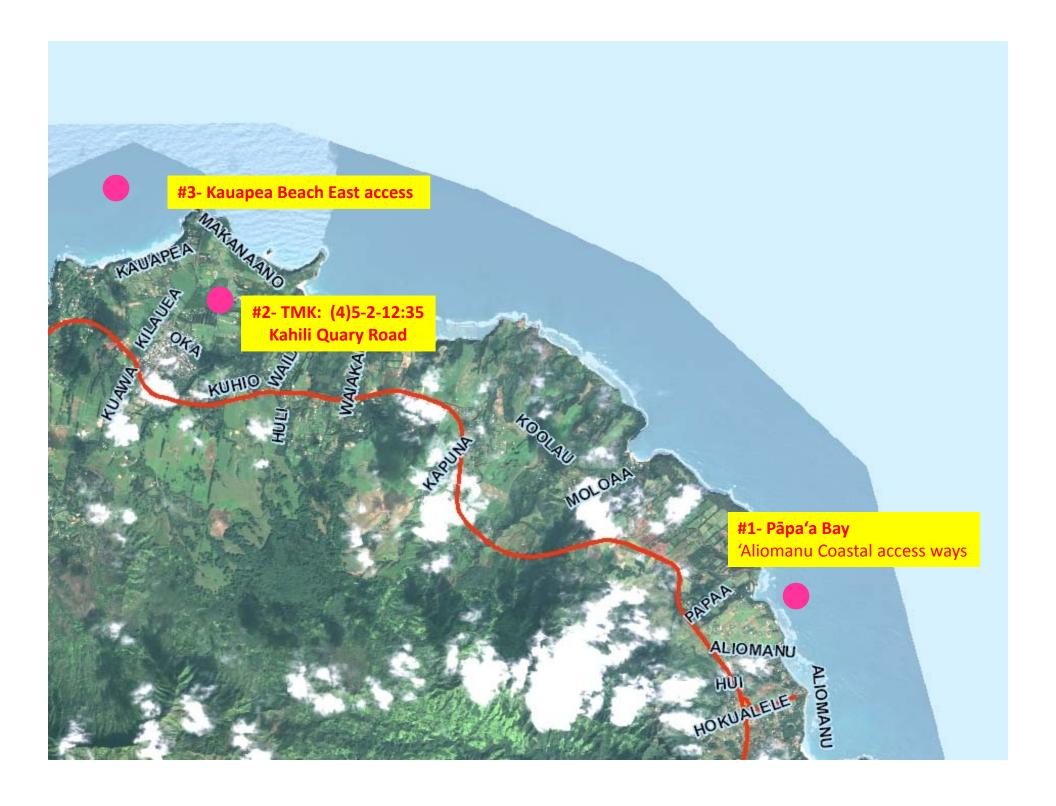
#### Appendix H

2014 East/West Fieldtrips 2015 South/West Fieldtrips

# OPEN SPACE COMMISSION FIELD TRIP

April 10, 2014

- PAPAA BAY
- KAHILI QUARRY ROAD
- KAUAPEA BEACH (EAST) ACCESS

















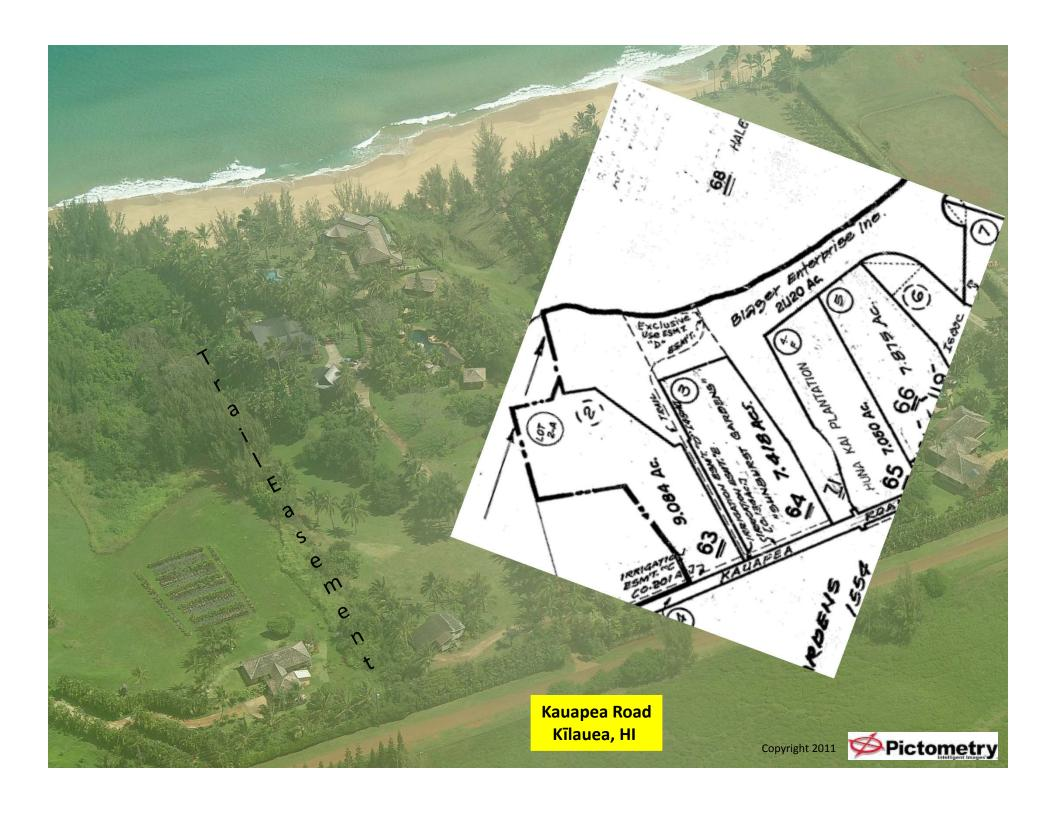




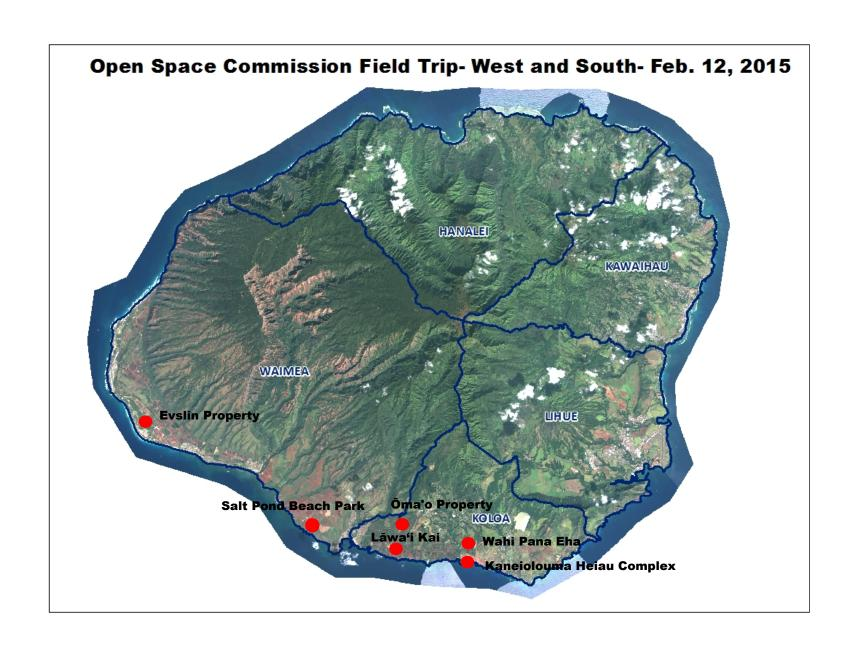












#### CGB/Evslin Property (TMK: 4-1-3-005-040,053,054) – Kekaha (Mamo Road)



CONT: CGB/Evslin Property (TMK: 4-1-3-005-040,053,054) – Kekaha (Mamo Road)



Ōma'o Property (TMK: 4-2-7-004-002) - off of Ōma'o Road



#### Appendix I

**Current and Prior Year's Priority Recommendations** 

#### **Current and Prior Years' Priority Recommendations**

#### Year 2015

#### Current Properties in the Dossier Process:

Access to Kukui'ula Bay (Kōloa District)

#### • Current Properties previously discussed by "ON HOLD"

- Kauapea Beach Access (Hanalei District)
- Pāpa'a Bay Beach Access (Kawaihau District)
- Salt Pond Beach Park Buffer Area for Protection of Hanapēpē Salt Pans (Waimea District)
- Kahoa o Kaneiolouma Preservation Area Expansion (South) (Originally called Kaneiolouma Heiau Complex Preservation Area Expansion (Kōloa District)
- Restoration and Expansion of Shoreline Access, Lāwa'i Kai to Port Allen (Kōloa District)
- Kaluanono & Halulu Fishpond Access (Hanalei District)
- Wahi Pana at Kiahuna (Kōloa District)
- Alekoko (Menehune) Fishpond (Līhu'e District)

#### • Current Properties previously discussed but "NO LONGER ACTIVE"

- Kaakaaniu Beach Access (Hanalei District)
- Proposed Piwai (Ōma'o) Recreation Area (Kōloa District)

#### **Year 2013**

#### • Current Properties in the Dossier Process:

- Access to Kukui'ula Bay (Kōloa District)
- Kauapea Beach Access (Hanalei District)
- o Pāpa'a Bay Beach Access (Kawaihau District)
- Kaakaaniu Beach Access (Hanalei District)

#### Current Properties previously discussed but "ON HOLD"

- Restoration and Expansion of Shoreline Access, Lāwa'i Kai to Port Allen (Kōloa District)
- Proposed Piwai (Ōma'o) Recreation Area (Kōloa District)
- Kaneiolouma Heiau Complex Preservation Area Expansion (South), also known as Nukumoi [sic] Surf Shop Property (Kōloa District)
- Salt Pond Beach Park Expansion (Mauka and West) (Waimea District)

#### Year 2011

#### Acquisition:

- Salt Pond Beach Park Expansion (Mauka and West) and Buffer Area for Protection of Hanapēpē Salt Pans (Waimea District)
- Proposed Piwai (Ōma'o) Recreation Area (Kōloa District)

 Kaneiolouma Heiau Complex Preservation Area Expansion (South) (Kōloa District)

#### Other Recommendations:

- Access to Kukui'ula Bay through the Former Hoban Property (Kōloa District)
- Restoration and Expansion of Shoreline Access, Lāwa'i Kai to Port Allen (Kōloa District)

#### **Year 2010**

#### Acquisition:

- Kaneiolouma Heiau Complex Preservation Area Expansion (South), also known as Nukumoi [sic] Surf Shop Property (Kōloa District)
- o Poʻipū Beach Park Expansion (West) at 2179 Hoone Road (Kōloa District)
- Access to Kukui'ula Bay through Former Hoban Property (Kōloa District)
- Proposed Piwai (Ōma'o) Recreation Area (Kōloa District)
- Restoration and Expansion of Shoreline Access, Lāwa'i Kai to Port Allen (Kōloa District)
- Salt Pond Beach Park Expansion (Mauka and West) and Buffer Area for Protection of Hanapēpē Salt Pans (Waimea District)

#### Year 2009

#### Acquisition:

- Black Pot Beach Park Expansion (Hanalei District)
- Salt Pond Beach Park Expansion and Buffer area for Protection of Hanapēpē Salt Pans (Waimea District)
- Kaneiolouma Heiau Complex-Nukumoi [sic] Surf Shop Property (Kōloa District)
- CGB/Evslin Property (Waimea District)

#### Acquisition without necessitating fund:

- Hoban access (Kōloa District)
- Kauapea Beach East access (Hanalei District)
- Kaakaaniu Beach (Larsen's Beach) access (Hanalei District)
- Pāpa'a Bay access (Kawaihau District)
- Waita Reservoir access (Kōloa District)
- Alexander Dam access (Kōloa District)

#### Partnerships for acquiring:

- o Hā'ena Point Properties (e.g., Brescia Property, Hanalei District)
- Coco Palms Property (Kawaihau District)
- Alekoko Fish Pond (Līhu'e District)
- Mahaulepu (Kōloa District)

#### **YEAR 2007-2008**

#### • Priority Recommendation:

- Black Pot Park Expansion (Hanalei District)
- Salt Pond Park Expansion (Waimea District)
- Haena Point (Brescia) (Hanalei District)
- North Kapaa Coastal Lands (Kawaihau District)
- CGB/Evslin (Waimea District)
- Haena Beach Park Lateral Access (Hanalei District)

#### • Secondary Recommendation:

- Hoban (Kōloa District)
- o Nokumoi Surf Shop (Kōloa District)
- Mahaulepu & Gillin's (including CJM and Haula (Kōloa District)
- Alekoko Fishpond (Līhu'e District)
- Coco Palms (Kawaihau District)
- Pāpa'a Bay Easement (Kawaihau District)

#### **YEAR 2006**

#### • Priority Acquisition:

- Black Pot Park Expansion (Hanalei District)
- Hoban (Kōloa District)
- Pāpa'a Bay (Kawaihau District)
- Kauapea Beach (Hanalei District)

#### Places/Parcels of Interest

- Nounou Trail Connector (Kawaihau District)
- Kealiakealanani (Hanalei District)
- North Kapa'a Coastal Lands (Kawaihau District)
- Alexander Reservoir Road (Kōloa District)
- Moelepe Trail Link (Kawaihau District)
- Kaneiolouma Heiau Expansion (Kōloa District)
- Hapa Road (Kōloa District)
- Nukoli'i Beach Park Expansion (Līhu'e District)
- Puolo Point (Waimea District)
- Moloa'a Trail and Coastal Lands (Hanalei District)

#### **YEAR 2005**

#### Acquisition:

- Hoban (Kōloa District)
- McCalla (Kōloa District)
- Knudsen Po'ipū (Kōloa District)
- Expansion of Po'ipū Beach Park (Kōloa District)
- Mahaulepu (Kōloa District)
- Pāpa'a Bay/Beach (Kawaihau District)

- Pīla'a (Hanalei District)
   Kauapea / Secret Beach 2 (Hanalei District)
   Expansion of Black Pot Park (Hanalei District)
   Canela Makai (Hanalei District)

#### Appendix J

2015 Survey Questionnaire

## County of Kauai Public Access, Open Space, and Natural Resources Preservation Fund Commission



### **Public Input Survey**

Assist with Planning Project for Public Benefit

#### **2015 Public Input Process**

The Public Access, Open Space, and Natural Preservation Fund Commission is asking for Kaua'i residence to participate in its Biennial Survey to identify strategies and/or acquisitions that will assist the County in its Open Space Fund planning.

**Please use this form** to share information about a place or access you would like to see protected or acquired.

Use one (1) Form for EACH Site Suggestion.

1.	Address, place name and/or common name of site
2.	Other helpful information like owner's name, tax map key (TMK #):
3.	What type of protection do you suggest for this place? (☑ one)
	acquire property $\ \square$ acquire easement
	other (specify):
4.	Why do you suggest this place? What's the opportunity / problem?

**Survey Period ends October 31, 2015**