

SHAPING TOMORROW'S KILAUEA

Honoring the Past, Building the Future.

COMMUNITY MEETING

March 13, 2025

AGENDA



- Introduction (County of Kaua'i)
- 2. Past Community Meetings (June & October 2024)
 - 2006 Kīlauea Town Plan
 - Progress Update
 - Kīlauea Town Expansion
 - o Process Overview
 - o Immediate Next Steps
 - Concept Site Layouts
 - o Community Feedback (from October 2024)
- 3. "Pre-Final" Concept Site Layout
- 4. Roadway & Structural Renderings
- 5. Next Steps & Contact Information
- 6. Pau













1. INTRODUCTION



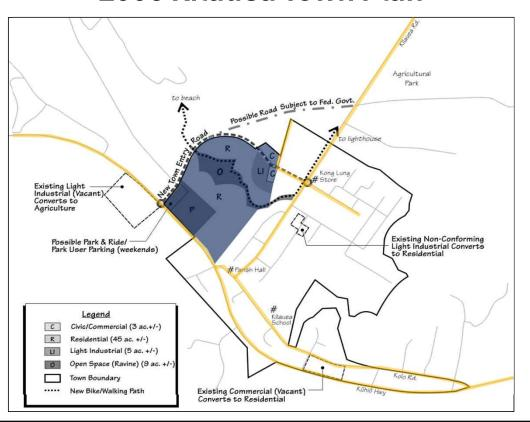
- Purpose of Community Meetings
- Site Maintenance
- Walking Tours
- Other County Project Updates
 - Sample County Covenants, Conditions, & Restrictions

Adam Roversi, Director *Kaua'i County Housing Agency*

2. COMMUNITY MEETING (JUNE 2024) 2006 Kīlauea Town Plan / Progress Update



2006 Kīlauea Town Plan



Progress Update



2. COMMUNITY MEETING (JUNE 2024) 2006 Kīlauea Town Plan / Progress Update



2006 Kīlauea Town Plan

- Expand to 40 acres of additional "residential community"
- ☐ Preserve the town character
- New housing (affordable and resident-oriented)
- ☐ Integrate natural features
- ☐Street systems based on "connectivity"

Progress Update

- ✓ Acquisition of 50 acres
- ✓ Design of "by-pass" road from Kuhio Highway to town core
- ✓ Secondary Public School
- ✓ Commercial town center
- ✓ Permanent Farmer's Market

2. COMMUNITY MEETING (JUNE 2024)

Kīlauea Town Expansion



Process Overview

- Community involvement
- Technical studies
- Conceptual layouts
- Conceptual designs
- Environmental compliance
- Construction design
- Federal, State, County permitting

Preliminary Engineering Report

- > Traffic Studies
- Housing/Market Analysis
- Drinking Water
- Wastewater Analysis

✓ Environmental Assessments

- > HRS Chapter 343
- ➤ NEPA
- Archaeological/Cultural Resources
- Biological Resources
- √ HRS Chapter 201H
- ✓ Zoning and Land Use
- ✓ Permits for Construction

2. COMMUNITY MEETING (JUNE 2024) Kilauea Town Expansion



Process Overview

- Community involvement
- Technical studies
- Conceptual layouts
- Conceptual designs
- Environmental compliance
- Construction design
- Federal, State, County permitting

Immediate Next Steps

- Land clearing for surveys and investigations
 - Topographic
 - Geotechnical
 - Archaeological
 - Biological
- Finalize Engineering & Architectural site layouts
- Design and construction of Namahana Parkway
- Design-specific studies

2. COMMUNITY MEETING (JUNE 2024)

Community Feedback



General Concerns About the Project

- Impact on utility infrastructure (including water and WWTP)
- Traffic and congestion
- Safety (including emergency facilities)
- Quality, town character, and over-development

Community Character and Lifestyle

- Standalone homes with yards
- Additional amenities (pool, gas station, workspace, parks)
- Additional services (laundromat, auto service, hardware stores, grocery)

Transportation, Mobility, and Housing

- Multigenerational, benefit local residents, ability to grow equity
- Not for temporary or part-time residents
- Support homeless and elderly
- Improved traffic (slower traffic, more bike paths, more sidewalks)

Kilauea Namahana - Community Land Use Summary

	Conceptual Alternative I			Conceptual Alternative II			Conceptual Alternative III		
Land Use	Acres	No. Units	Units/Acre	Acres	No. Units	Units/Acre	Acres	No. Units	Units/Acre
Single Family (SF)	17.7	177	10	22.3	223	10	16.9	169	10
Multi Family (MF)	6.3	126	20	6.8	136	20	8	160	20
Live Work (LW)	3.7	55	15	0.9	15	17	0.9	15	17
Commercial (C)	2.6			0.7			2.2		
Greenway	6			6			6		
Park (PK)	0.4			0.4			0.4		
Wastewater Treatment Plant	1			1			1.3		
County/Public Use (COK)	2			1.6			1.5		
Light Industrial (LI)	2.2			1.6			0		



2. COMMUNITY FEEDBACK

Concept Site Layouts (October 2024)



Concept Site Alternative I (Positive Feedback)

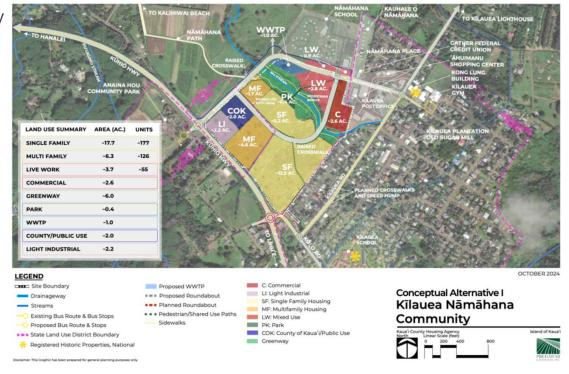
- Balanced with good mix of residential, commercial, light industrial uses that cater to the needs of the community
- Single-family homes blend well with existing community
- Commercial and live-work consistent with existing core

Concept Site Alternative I (Suggestions)

- Relocate light industrial space along Kuhio Highway
- Decrease acreage of light industry; merge into live-work
- Concern to isolate school with live-work spaces

Other General Suggestions:

- Relocate WWTP along Kuhio Highway
- Roadways may be too wide; concern for safety
- Additional pocket parks within housing units
- Ensure water availability for expansion



2. COMMUNITY FEEDBACK

Concept Site Layouts (October 2024)



Concept Site Alternative II (Positive Feedback)

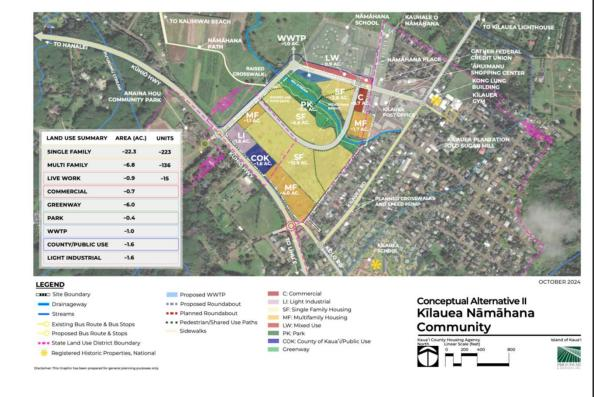
- Size and location of commercial areas; more single-family (SF) units
- Need for SF and multi-family (MF) addressed
- Reduced commercial area

Concept Site Alternative II (Suggestions)

- Relocate light industrial and MF near town core
- Inclusion of more planned park space
- Consider the view-plane across the plateau

Other General Suggestions:

- Inclusion of emergency services
- Inclusion of additional shared paths



2. COMMUNITY FEEDBACK

Concept Site Layouts (October 2024)



Concept Site Alternative III (Positive Feedback)

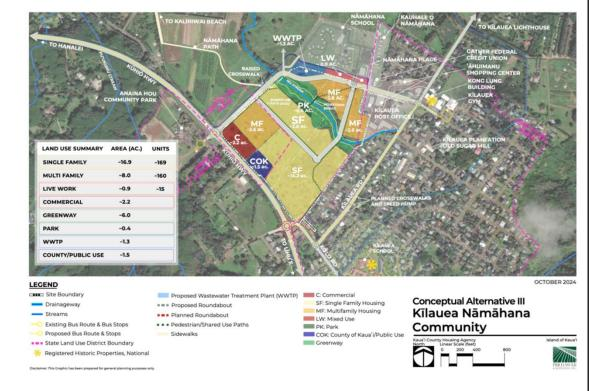
- Most MF units of all layouts; more housing options for residents
- Namahana Parkway aligns better with natural terrain
- Largest WWTP of all layouts

Concept Site Alternative III (Suggestions)

- Relocate commercial along Kuhio Highway
- Relocate MF across park space
- Need for some light industrial space

Other General Suggestions:

- Relocation of the WWTP away from school
- Inclusion of more roundabouts
- Inclusion of emergency services



3. REVISED "PRE-FINAL" SITE LAYOU Town Expansion Kīlauea





LEGEND

□ Site Boundary

Drainageway Streams

Registered Historic Properties, National

Disclaimer: This Graphic has been prepared for general planning purposes only.

Sidewalks

Planned Roundabouts

Proposed Roundabouts

— Existing Bus Route & Stops

SF: Single Family Housing MF: Multifamily Housing

CC: Cottage Court Duplex LW: Mixed Use

C: Commercial

COK: County of Kaua'i/Public Use

PK: Park Greenway

TBD

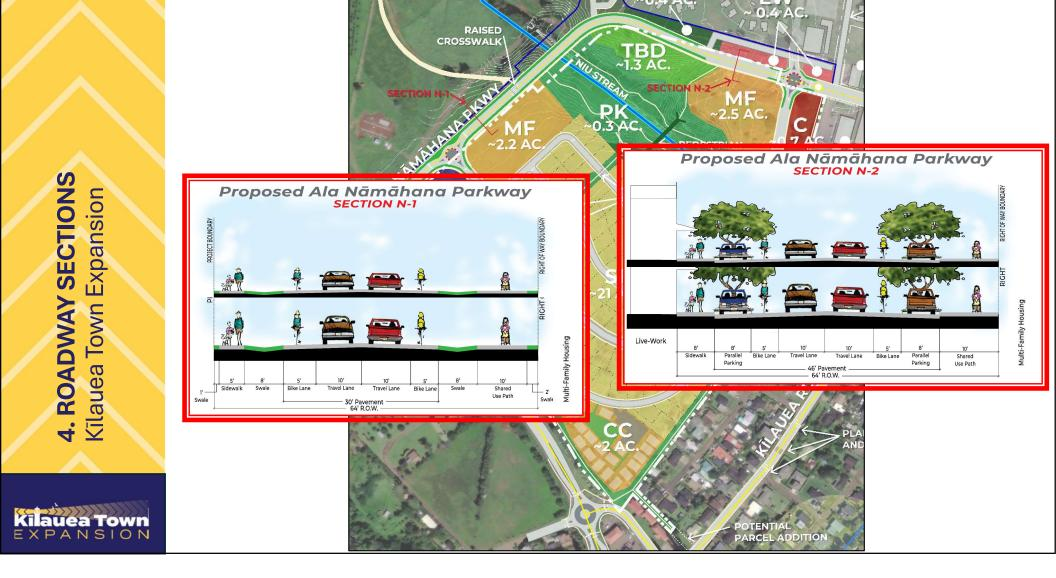
DRAFT SITE PLAN Kīlauea Nāmāhana Community

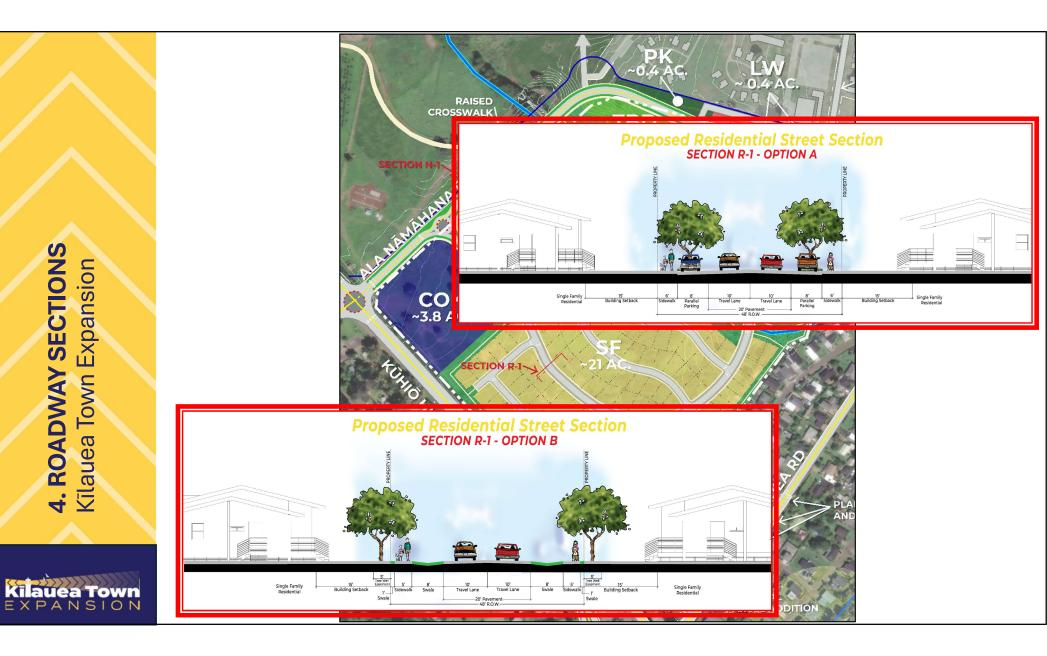
MARCH 2025



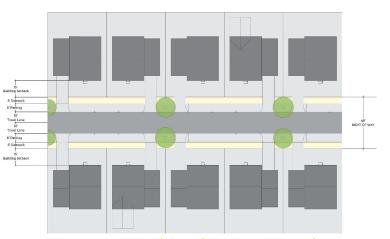
Island of Kauaʻi

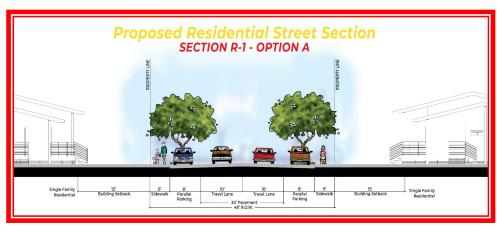




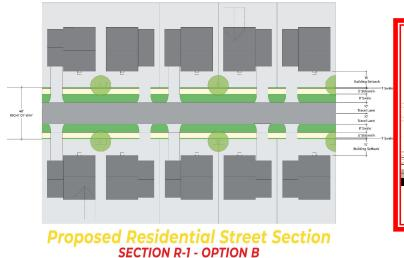


4. ROADWAY SECTIONS Kilauea Town Expansion













4. ARCHITECTURAL RENDERINGS Kilauea Town Expansion

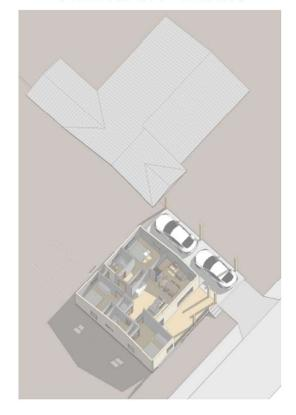
Kilauea Town EXPANSION

2 BEDROOM + 1 BATH

BUILDING SF: 800 SF LANAI: 160 SF TOTAL: 960 SF

CARPORT: 300 SF

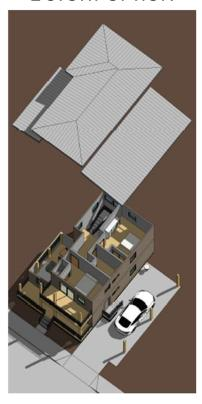
3 BEDROOM + 2 BATH



BUILDING SF: 880 SF LANAI: 200 SF TOTAL: 1,080 SF

CARPORT: 460 SF

2 STORY OPTION



BUILDING SF: 1,300 SF LANAI: 280 SF TOTAL: 1,580 SF

CARPORT: 380 SF

5. NEXT STEPS



- Review and Comment on Site Layout
- Finalize Site Layout
 - Lot sizes
 - Roadway Design
 - Infrastructure
- Ongoing Studies:
 - Wastewater, traffic, archaeological, market analysis

6. CONTACT INFORMATION



Project Website:

www.Kauai.gov/OurKilauea

Contact Email:

OurKilauea@kauai.gov

Meeting Sign-in:



- Announcements
- Subscribe
- Surveys and results
- Other Resources
- Documents
 - 2006 Kīlauea Town Plan
 - 2018 Kaua'i County General Plan
- Presentations
- Concept designs



SHAPING TOMORROW'S KILAUEA

Honoring the Past, Building the Future.

Project Website:

www.Kauai.gov/OurKilauea

Contact Email:

OurKilauea@kauai.gov









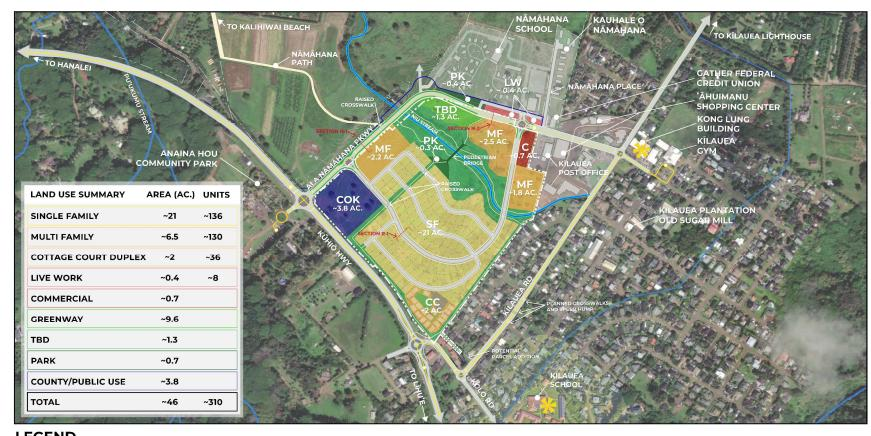






3. REVISED "PRE-FINAL" SITE LAYOU Town Expansion Kīlauea





LEGEND

□ Site Boundary

Drainageway Streams

Registered Historic Properties, National

Sidewalks

Planned Roundabouts

Proposed Roundabouts

— Existing Bus Route & Stops

SF: Single Family Housing MF: Multifamily Housing

CC: Cottage Court Duplex

LW: Mixed Use C: Commercial

COK: County of Kaua'i/Public Use

PK: Park

Greenway

TBD

DRAFT SITE PLAN Kīlauea Nāmāhana Community

MARCH 2025



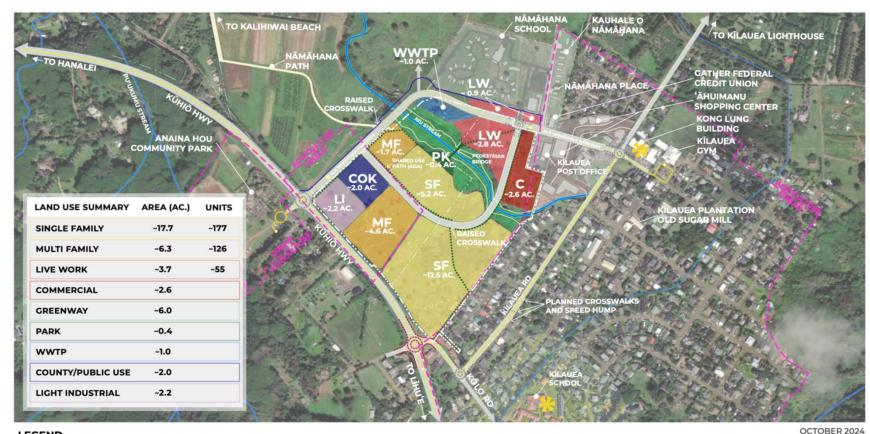


Island of Kauaʻi

Disclaimer: This Graphic has been prepared for general planning purposes only.

(October 2024) 2. COMMUNITY MEETING Concept Site Layouts (Octo





LEGEND

Site Boundary

Drainageway Streams

Existing Bus Route & Bus Stops

Proposed Bus Route & Stops ■■ State Land Use District Boundary

Registered Historic Properties, National

Proposed WWTP ■■■ Proposed Roundabout ■■ Planned Roundabout • • Pedestrian/Shared Use Paths Sidewalks

C: Commercial LI: Light Industrial SF: Single Family Housing MF: Multifamily Housing LW: Mixed Use PK: Park COK: County of Kaua'i/Public Use

Greenway

Conceptual Alternative I Kīlauea Nāmāhana Community



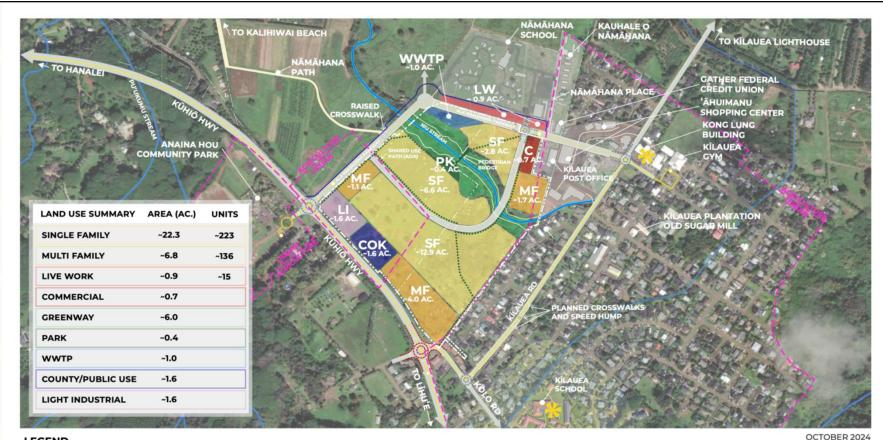
Island of Kaua'i



Disclaimer: This Graphic has been prepared for general planning purposes only.







LEGEND

Site Boundary

Drainageway

Streams Existing Bus Route & Bus Stops

Proposed Bus Route & Stops ■■ State Land Use District Boundary

Registered Historic Properties, National

■■■ Proposed Roundabout ■■ Planned Roundabout • • Pedestrian/Shared Use Paths Sidewalks

Proposed WWTP

C: Commercial LI: Light Industrial SF: Single Family Housing MF: Multifamily Housing LW: Mixed Use

PK: Park

COK: County of Kaua'i/Public Use

Greenway

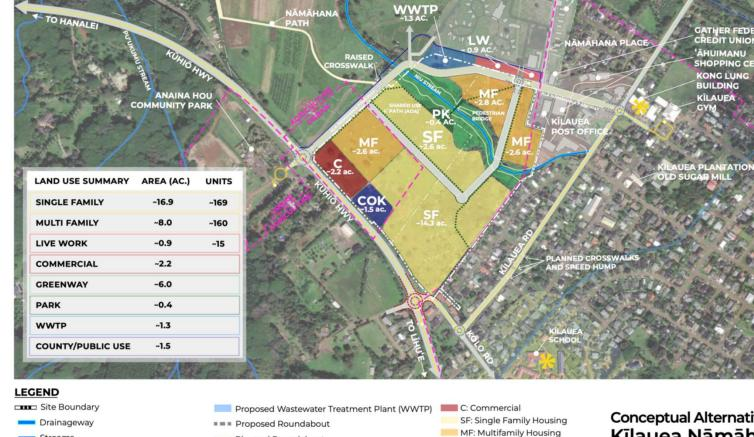
Conceptual Alternative II Kīlauea Nāmāhana Community



Island of Kaua'i



(October 2024) 2. COMMUNITY MEETING Concept Site Layouts (Octo



TO KALIHIWAI BEACH

OCTOBER 2024

TO KILAUEA LIGHTHOUSE

CATHER FEDERAL CREDIT UNION

'ĀHUIMANU SHOPPING CENTER KONG LUNG BUILDING

KĪLAUEA

Streams

Existing Bus Route & Bus Stops

Proposed Bus Route & Stops

■■ State Land Use District Boundary

Registered Historic Properties, National

■■ Planned Roundabout LW: Mixed Use • • Pedestrian/Shared Use Paths PK: Park Sidewalks COK: County of Kaua'i/Public Use Greenway

Conceptual Alternative III Kīlauea Nāmāhana Community



Island of Kaua'i



Disclaimer: This Graphic has been prepared for general planning purposes only.

